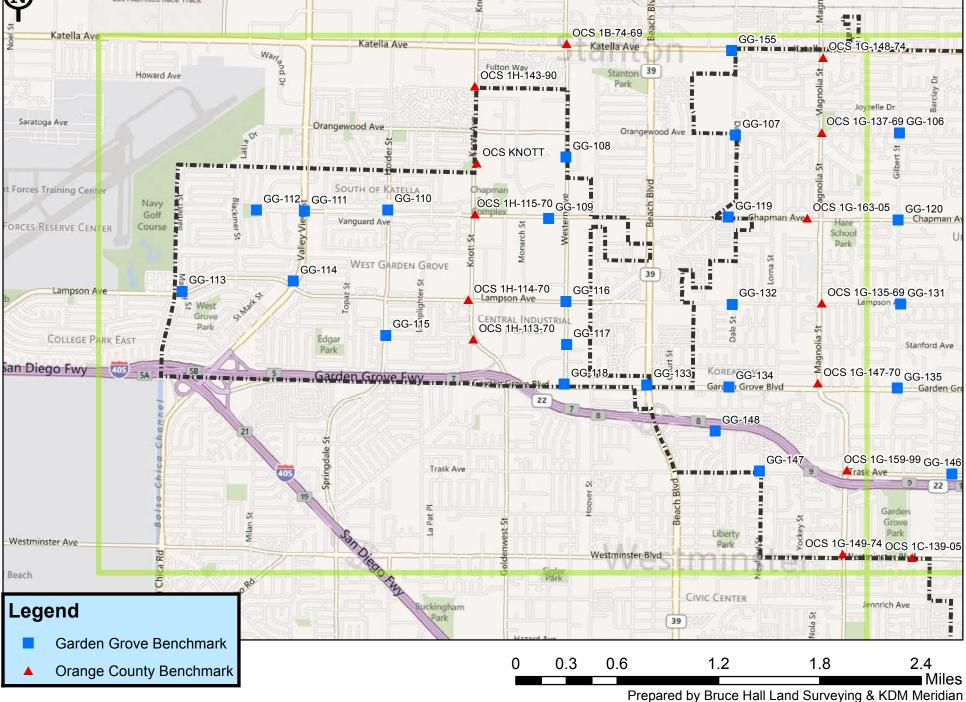
# **CITY OF GARDEN GROVE**

**Citywide Benchmark Modernization** 



Garden Grove 2012 Benchmark System (Index Map) RIANGLE ORCES RESERVE CENTER ainin Center WEST GARDEN GROVE Lamr son Ave Lampson Ave LLEGE PARK EAS Stanford Ave. en Grove Avd Westminster Blvd W 17th St each CIVIC N Harbor Blvd CENTER Westminster MCDONNELL HARBOR Memorial CENTER Park. Mall Bolsa Ave W 1st St Midway City BRISTOL W 1st S LITTLE SAIGON Golden Bella Terra Edinge Ave Edinger Ave Legend Regional W Edinger Ave Garden Grove Benchmark Park **Orange County Benchmark** WINTERSBURG City of Garden Grove Limits OCEAN VIEW W Warner Ave

Garden Grove 2012 Benchmark System (SHEET 1) OS ALAMITOS RACE COURSE Pacific Ave Los Alamitos Race Track OCS 1B-74-69 Katella Ave GG-155 Katella Ave. OCS 1G-148-74 Warrand Fulton Way OCS 1H-143-90 Howard Ave Dr Joyzelle Dr OCS 1G-137-69 GG-106 Saratoga Ave □ GG-107 Orangewood Ave Orangewood Ave GG-108 **OCS KNOTT** SOUTH OF KATELLA 111 GG-110 GG-112 GG-111 OCS 1H-115-70 GG-109 **♦** GG-119 OCS 1G-163-05 Golf --- Chapman-Ave ORCES RESERVE CENTER School WEST GARDEN GROVE GG-114 ₹ GG-113 OCS 1H-114-70 GG<sup>1</sup>116 Lampson Ave GG-132 OCS 1G-135-69 GG-131 GG-115 Park OCS 1H-113-70 GG-117 COLLEGE PARK EAST Edgar Stanford Ave Park OCS 1G-147-70 GG-135 GG-118 GG-133 -Garden-Gr GG-148 OCS 1G-159-99 GG-146 GG-147 Trask Ave Garden Liberty OCS 1G-149-74 OCS 1C-139-05 Westminster Ave Beach CIVIC CENTER nnrich Ave Buckingham



Garden Grove 2012 Benchmark System (SHEET 2) Pacific Ave Disney's California GG-156 OCS 1B-103-04 OCS 1B-104-04 GG-157 E Katella Ave. PLATINUM TRIANGLE Angel Stad Joyzelle Dr. OCS 1G-137-69 GG-106 GG-105 GG-104 GG-103 GG-102 GG-101 E Orangew Vickers Dr Daniel Ave Wilken Way OCS 1G-163-05 GG-120 OCS SA-278-75 OCS SA-188-70 GG-124 GG-121 GG-122 GG-123 GG-125 nan-Ave Chapman Ave apman Ave School UPTOWN Jerry Ln THE BLOCK Haven Park OCS 1G-135-69 GG-131 GG-130 GG-129 GG-128 GG-127 OCS 1F-161-92 OCS SA-186-70 OCS SA-189-70 GG-126 Stanford Ave Grove Hospital OCS 1G-147-70 GG-135 GG-138 GG-139 GG-140 GG-159 OCS SA-304-82 OCS SA-185-70 OCS SA-305-82 GG-136 GG-137 -Garden Grove Blvd W Park Ln Paloma Ave OCS 1G-159-99 GG-146 GG-145 GG-143 GG-142 OCS 1F-160-92 OCS SA-222-70 GG-141 GG-144 Trask Ave Garden OCS 1G-149-74 OCS 1C-139-05 OCS 1C-112-69 Bristol OCS 1C-111-69 OCS 1F-167-99 OCS 1C-137-99 Marketplace W-17th-St Santa Ana College Jennrich Ave Legend W 12th St Garden Grove Benchmark 1.2 2.4 0.3 0.6 1.8 0 **Orange County Benchmark** 

Garden Grove 2012 Benchmark System (SHEET 3) Grove OCS 1G-149-74 OCS 1C-139-05 OCS 1C-111-69 OCS 1C-112-69 Bristol OCS 1C-136-99 OCS 1F-167-99 OCS 1C-137-99 Marketplace W 17th St Santa Ana College nnrich Ave Jennrich Ave Nola St W 12th St **Bristol St** GG-150 GG-151 GG-152 Willowick Golf Rosita Course Civic Center Dr W Parkilew Ave Z NORTH HARBOR W 5th St BRIST W 3rd St Purdy St GG-153 OCS SA-313-83 W 1st St W 1st S 35 Bishop Pl OCS SA-223-70 GG-154 W Willits St Jerome 5 Park ©CS FV-70-70 OCS FV-66-70 Harbor Blvd S King Edinger Ave. W Wilshire Ave David L Baker Monroe Fountain Memorial Valley Golf W Edinger Ave Recreation Course Centennial Regional W Pomona St Center Heil Ave Heil Ave Harbor Blvd Mile Square Regional Park W St Andrew py W St Andrew F Mile Square Golf Course Plavan istol St Warner Ave Warner Ave W Warner Ave Valley clid St W Warner Ave Reg'l Blvd Legend Thornton W Segerstrom Ave Park Garden Grove Benchmark 0.3 1.2 1.8 2.4 0.6 0 **Orange County Benchmark** 



DATUM: NAVD-88 (GG2012 ADJ)

**BENCHMARK:** 

**GG-101** 

#### **MONUMENT DATA**

Description: 2 3/4" BRONZE DISK

Stamping: CITY G.G. BM

Center Mark: X

Date: 12/23/2011

By: BH/KDM

#### Location:

OCS 1B-103-04 OCS 1B-104-04 W Katella Ave GG-102 GG-101 Daniel Ave Wilken Way

**GG-125** 

© 2010 NAVTEC® AND 8-04 2012 Microsoft Corporation

**CONTEXT MAP** 



**LOCATOR MAP** 

SOUTHWEST QUADRANT OF WEST ST. & ORANGEWOOD AVE. 30' WEST OF B.C.R., 1.5' SOUTH OF CURB FACE LEVEL WITH SIDEWALK.

GG-124

apman Ave

#### **MONUMENT PHOTO**

#### **CONTEXT PHOTO (EAST)**



**LOCATION DATA** 

#### **ELEVATION DATA**

33.7960014 Latitude:

Elevation: 117.683

Level Date: 2012 Longitude: -117.9241897

2012 Adjustment Date: Datum: NAD83 OCS 2007.00 EPOCH

#### MISC DATA AND NOTES

1973 Name: GG-C-1-67 Notes:

115.604 1973 (NGVD29) Elv:

Destroyed:



DATUM: NAVD-88 (GG2012 ADJ)

GG-157

GG-103

GG-123

**BENCHMARK: GG-102** 

#### **MONUMENT DATA**

Description: 2 3/4" BRONZE DISK

Stamping: CITY G.G. BM

Center Mark: NONE

Date: 12/23/2011

By: BH/KDM

#### Location:

**CONTEXT MAP** 

OCS 1B-103-04

GG-102

Daniel Ave

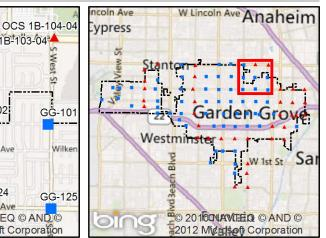
GG-124

apman Ave

© 2010 NAVTEQ © AND ©

2012 Microsoft Corporation





NORTHWEST QUADRANT OF ORANGEWOOD AVE. & NINTH ST. 1' WEST OF E.C.R., 7' NORTH OF CURB FACE 0.2' BELOW FINISHED GRADE

#### **MONUMENT PHOTO**

#### **CONTEXT PHOTO (EAST)**





#### **ELEVATION DATA**

**LOCATION DATA** 

Elevation: 113.542 33.7960864 Latitude:

Level Date: 2012 Longitude: -117.9328239

2012 Adjustment Date: Datum: NAD83 OCS 2007.00 EPOCH

#### MISC DATA AND NOTES

1973 Name: GG-C-2-64 Notes:

111.491 1973 (NGVD29) Elv:

Destroyed:



DATUM: NAVD-88 (GG2012 ADJ)

GG-158

GG-104

GG-122

Vickers Dr

**BENCHMARK:** 

**GG-103** 

#### **MONUMENT DATA**

Description: HEX BAR IN WELL

Stamping:

Center Mark: PUNCH

Date: 12/23/2011

By: BH/KDM

Location:

**CONTEXT MAP** 

GG-157

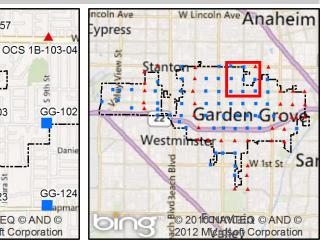
**GG-103** 

GG-123

© 2010 NAVTEQ © AND ©

2012 Microsoft Corporation

**LOCATOR MAP** 



C.L. INTERSECTION OF EUCLID ST. & ORANGEWOOD AVE. DOWN 1.2' IN WELL

## **MONUMENT PHOTO**

## **CONTEXT PHOTO (NORTH)**





#### **ELEVATION DATA**

33.7959048 Latitude:

Elevation: 107.043

Level Date: 2012 Longitude: -117.9413035

2012 Adjustment Date: Datum: NAD83 OCS 2007.00 EPOCH

#### MISC DATA AND NOTES

1973 Name: GG-C-3-70 Notes:

105.083 1973 (NGVD29) Elv:

Destroyed:



DATUM: NAVD-88 (GG2012 ADJ)

**BENCHMARK: GG-104** 

#### **MONUMENT DATA**

Description: 2 3/4" BRONZE DISK

Stamping: CITY G.G. BM

Center Mark: NONE

Date: 12/23/2011

By: BH/KDM

Location:

GG-156 GG-158

**CONTEXT MAP** 



**LOCATOR MAP** W Lincoln Ave Anaheim ncoln Ave Cypress © 2010 NAVIER © AND © 2012 Microsoft Corporation

SOUTHWEST QUADRANT OF ORANGEWOOD AVE. & PALMWOOD ST. 1.8' WEST OF B.C.R., 1.7' SOUTH OF CURB FACE, FLUSH

#### **MONUMENT PHOTO**

### **CONTEXT PHOTO (EAST)**



**LOCATION DATA** 

#### **ELEVATION DATA**

100.152 33.7962449 Latitude:

Level Date: 2012 Longitude: -117.9497626

2012 Adjustment Date: Datum: NAD83 OCS 2007.00 EPOCH

#### MISC DATA AND NOTES

1973 Name: GG-C-4-64 Notes:

98.149 1973 (NGVD29) Elv:

Destroyed:

Elevation:



DATUM: NAVD-88 (GG2012 ADJ)

BENCHMARK: **GG-105** 

## MONUMENT DATA

Description: 2 1/2" BRONZE DISK

Stamping: CITY OF GARDEN GROVE

**BENCHMARK** 

Center Mark: PUNCH IN TRIANGLE

Date: 12/23/2011

By: BH/KDM

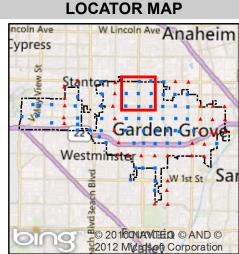
Location:

# 

2010 NAVTEQ @ AND ©

2012 Microsoft Corporation

**CONTEXT MAP** 



NORTHWEST QUADRANT OF BROOKHURST ST. & ORANGEWOOD AVE. 20' NORTH OF B.C.R., 4' WEST OF CURB FACE, IN SOUTHWEST CORNER OF A 5'  $\times$  4.5' CATCH BASIN

#### **MONUMENT PHOTO**



#### **CONTEXT PHOTO (SOUTH)**



**LOCATION DATA** 

#### **ELEVATION DATA**

00 7000547

Elevation: 92.377 Latitude: 33.7960517

Level Date: 2012 Longitude: -117.9589259

Adjustment Date: 2012 Datum: NAD83 OCS 2007.00 EPOCH

#### **MISC DATA AND NOTES**

1973 Name: Notes:

1973 (NGVD29) Elv:

Destroyed:



DATUM: NAVD-88 (GG2012 ADJ)

BENCHMARK:

**GG-106** 

#### MONUMENT DATA

Description: 2 3/4" BRONZE DISK

Stamping: CITY G.G. BM

Center Mark: NONE

Date: 12/23/2011

By: BH/KDM

Location:

OCS 1G-163-05 GG-120 GG-121

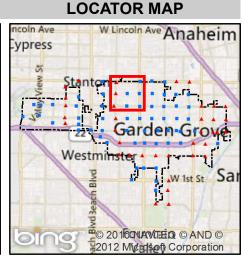
Ave

OCS 1G-163-05 GG-120 GG-121

Chapman Ave

2012 Microsoft Corporation


**CONTEXT MAP** 



NORTHEAST QUADRANT OF ORANGEWOOD AVE. & GILBERT ST. 10.5' NORTH OF E.C.R., 1.7' EAST OF CURB FACE, 0.1' BELOW SIDEWALK

#### **MONUMENT PHOTO**

#### **CONTEXT PHOTO (SOUTH)**



**LOCATION DATA** 

-117.9674285

#### **ELEVATION DATA**

84.895

2012

Latitude: 33.7960249

Adjustment Date: 2012 Datum: NAD83 OCS 2007.00 EPOCH

#### **MISC DATA AND NOTES**

Longitude:

1973 Name: GG-C-6-67 Notes:

1973 (NGVD29) Elv: 82.940

Destroyed:

Elevation:

Level Date:



DATUM: NAVD-88 (GG2012 ADJ)

BENCHMARK:

**GG-107** 

#### MONUMENT DATA

Description: 2 3/4" BRONZE DISK

Stamping: CITY G.G. BM

Center Mark: NONE

Date: 12/23/2011

By: BH/KDM

#### Location:

GG-155

Ave

GG-155

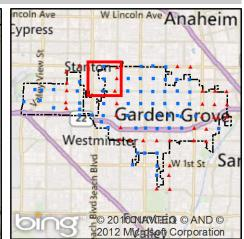
GG-107

GG-107

GG-119

G

**CONTEXT MAP** 



**LOCATOR MAP** 

SOUTHWEST QUADRANT OF ORANGEWOOD AVE. & DALE ST. 8.8' NORTH OF E.C.R., 1.5' WEST OF CURB FACE IN H&ICAP RAMP, FLUSH

#### **MONUMENT PHOTO**



### **CONTEXT PHOTO (SOUTH)**



#### **ELEVATION DATA**

LOCATION DATA

Elevation: 71.795 Latitude: 33.7955995

Level Date: 2012 Longitude: -117.9842878

Adjustment Date: 2012 Datum: NAD83 OCS 2007.00 EPOCH

#### **MISC DATA AND NOTES**

1973 Name: GG-C-7-64 Notes:

1973 (NGVD29) Elv: 69.846

Destroyed:



DATUM: NAVD-88 (GG2012 ADJ)

OCS 1H-143-90

OCS KNOTT

OCS 1H-115-70 GG

BENCHMARK: **GG-108** 

#### MONUMENT DATA

Description: 2 1/2" BRONZE DISK

Stamping: CITY OF GARDEN GROVE

**BENCHMARK** 

Center Mark: PUNCH IN TRIANGLE

Date: 12/29/2011

By: BH/KDM

Location:

#### **CONTEXT MAP**

OCS 1B-74-69

GG-108

© 2010 NAVTEQ © AND ©

2012 Microsoft Corporation

Stanton 39 Park

Orangewood A

#### **LOCATOR MAP**



SOUTHWEST QUADRANT OF WESTERN AVE. & DOIG DR., IN SOUTHWEST CORNER OF A 22' X 4' CATCH BASIN 3.5' WEST OF CURB FACE

#### **MONUMENT PHOTO**

#### **CONTEXT PHOTO (NORTH)**





#### **ELEVATION DATA**

#### **LOCATION DATA**

Elevation: 55.418 Latitude: 33.7934791

Level Date: 2012 Longitude: -118.0017020

Adjustment Date: 2012 Datum: NAD83 OCS 2007.00 EPOCH

#### **MISC DATA AND NOTES**

1973 Name: Notes:

1973 (NGVD29) Elv:

Destroyed:



DATUM: NAVD-88 (GG2012 ADJ)

BENCHMARK: **GG-109** 

#### MONUMENT DATA

Description: 2 1/2" BRONZE DISK

Stamping: CITY OF GARDEN GROVE

**BENCHMARK** 

Center Mark: PUNCH IN TRIANGLE

Date: 12/29/2011

By: BH/KDM

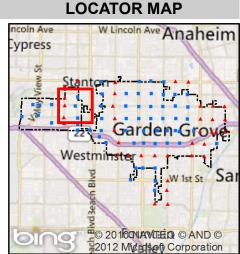
Location:

# Orangewood GG-108 OCS KNOTT Chapman OCS:1H-115-70 GG-109 Orangewood GG-108 Orangewood

GG:116

© 2010 NAVTEQ © AND © 2012 Microsoft Corporation

**CONTEXT MAP** 



SOUTHWEST QUADRANT OF CHAPMAN AVE. & WESTERN AVE. 495' WEST OF B.C.R., 3.5' SOUTH OF CURB FACE, IN SOUTHEAST CORNER OF A 7' X 4' CATCH BASIN

OCS 1H-114-70

Lampson Ave

#### **MONUMENT PHOTO**

# 109

#### **CONTEXT PHOTO (EAST)**



#### **ELEVATION DATA**

LOCATION DATA

Elevation: 52.882 Latitude: 33.7881911

Level Date: 2012 Longitude: -118.0033649

Adjustment Date: 2012 Datum: NAD83 OCS 2007.00 EPOCH

#### **MISC DATA AND NOTES**

1973 Name: Notes:

1973 (NGVD29) Elv:

Destroyed:



DATUM: NAVD-88 (GG2012 ADJ)

BENCHMARK: **GG-110** 

#### MONUMENT DATA

Description: 2 1/2" BRONZE DISK

Stamping: CITY OF GARDEN GROVE

**BENCHMARK** 

Center Mark: PUNCH IN TRIANGLE

Date: 12/29/2011

By: BH/KDM

#### Location:

Orangewood Ave

OCS KNOTT

SOUTH OF KATELLA
GG-110

Vanguard Ave

OCS 1H-115-70

WEST GARDEN GROVE

© 2010 NAVTEQ © AND ©

2012 Microsoft Corporation

OCS 1H-114-70

**CONTEXT MAP** 



**LOCATOR MAP** 

NORTHWEST QUADRANT OF CHAPMAN AVE. & SPRINGDALE ST., 16' NORTH OF B.C.R., 4' WEST OF CURB FACE, IN TOP OF CURB AT SOUTH SIDE OF CROSS-GUTTER

GG-114

#### **MONUMENT PHOTO**

#### **CONTEXT PHOTO (SOUTH)**



**LOCATION DATA** 

#### **ELEVATION DATA**

38.109 Latitude: 33.7886694

Level Date: 2012 Longitude: -118.0199162

Adjustment Date: 2012 Datum: NAD83 OCS 2007.00 EPOCH

#### **MISC DATA AND NOTES**

1973 Name: Notes:

1973 (NGVD29) Elv:

Destroyed:

Elevation:



Orangewood Ave

SOUTH OF K

Vanguard Av

2010 NAVTEQ @ AND @

2012 Microsoft Corporation

DATUM: NAVD-88 (GG2012 ADJ)

BENCHMARK: **GG-111** 

#### MONUMENT DATA

Description: HEX BAR IN WELL

Stamping:

Center Mark: PUNCH

Date: 12/29/2011

By: BH/KDM

Location:

**CONTEXT MAP** 

GG-112 GG-111

**LOCATOR MAP** 



C.L. INTERSECTION OF CHAPMAN AVE. & VALLEY VIEW ST., DOWN 1.0' IN WELL

#### **MONUMENT PHOTO**

### **CONTEXT PHOTO (NORTH)**





#### **ELEVATION DATA**

**LOCATION DATA** 

Elevation: 31.541 Latitude: 33.7884440

Level Date: 2012 Longitude: -118.0284941

Adjustment Date: 2012 Datum: NAD83 OCS 2007.00 EPOCH

#### **MISC DATA AND NOTES**

1973 Name: GG-E-15-72 Notes:

1973 (NGVD29) Elv: 29.581

Destroyed:



Orangewood

SOUT

GG-112 GG-111

© 2010 NAVTEQ © AND © 2012 Microsoft Corporation

GG-114

DATUM: NAVD-88 (GG2012 ADJ)

BENCHMARK: **GG-112** 

# MONUMENT DATA

Description: 2 3/4" BRONZE DISK

Stamping: CITY G.G. BM

Center Mark: NONE

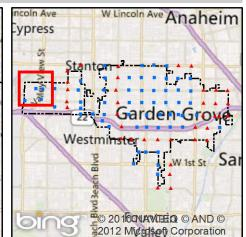
Date: 12/29/2011

By: BH/KDM

#### Location:

**CONTEXT MAP** 





WESTERLY PORTION OF CHAPMAN AVE. & SAINT MARK ST., 55' WEST OF THE C.L. INTERSECTION OF CHAPMAN AVE. & SAINT MARK ST., 24.5' WEST OF CURB FACE, 9.3' WEST OF EASTGATE PARK SIGN, IN GRASS PARK ON APPROXIMATE PROD OF THE C.L. OF CHAPMAN AVE.

€ GG-113

ourse

#### **MONUMENT PHOTO**

### **CONTEXT PHOTO (EAST)**





#### **ELEVATION DATA**

**LOCATION DATA** 

Elevation: 30.709 Latitude: 33.7884628

Level Date: 2012 Longitude: -118.0334231

Adjustment Date: 2012 Datum: NAD83 OCS 2007.00 EPOCH

#### **MISC DATA AND NOTES**

1973 Name: GG-E-16-64 Notes:

1973 (NGVD29) Elv: 28.725

Destroyed:



DATUM: NAVD-88 (GG2012 ADJ)

**BENCHMARK: GG-113** 

#### **CONTEXT MAP**

#### **LOCATOR MAP**

Description: 2 1/2" BRONZE DISK

Stamping: CITY OF GARDEN GROVE

**MONUMENT DATA** 

**BENCHMARK** 

Center Mark: PUNCH IN TRIANGLE

Date: 12/29/2011

By: BH/KDM

Center GG-112 Navy Golf E CENTER Course **GG-11** ₹ GG-113 pson Ave Grove Park EGE PARK EAST



Location:

NORTHWEST QUADRANT OF LAMPSON AVE. & MANLEY ST., 13' NORTH OF B.C.R., 4' WEST OF CURB FACE, IN NORTHWEST CORNER OF A 6.5' X 4.5' CATCH BASIN


© 2010 NAVTEQ © AND ©

2012 Microsoft Corporation

#### **MONUMENT PHOTO**

#### **CONTEXT PHOTO (SOUTH)**





#### **ELEVATION DATA**

#### **LOCATION DATA**

Elevation: 23.116

33.7813848 Latitude:

Level Date: 2012

Longitude: -118.0409320

Adjustment Date: 2012

Datum: NAD83 OCS 2007.00 EPOCH

#### MISC DATA AND NOTES

1973 Name:

Notes:

1973 (NGVD29) Elv:

Destroyed:



SOUTH O

Vanguard Av

DATUM: NAVD-88 (GG2012 ADJ)

BENCHMARK: **GG-114** 

#### **MONUMENT DATA**

Description: 2 1/2" BRONZE DISK

Stamping: CITY OF GARDEN GROVE

**BENCHMARK** 

Center Mark: PUNCH IN TRIANGLE

Date: 12/29/2011

By: BH/KDM

#### Location:

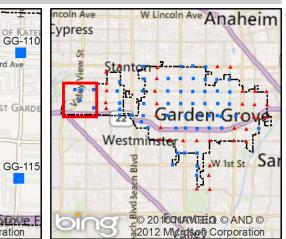
**CONTEXT MAP** 

GG-112 GG-111

GG-114

2012 Microsoft Corporation

**LOCATOR MAP** 



NORTHWEST QUADRANT OF VALLEY VIEW ST. & LAMPSON AVE., 99' NORTH OF THE B.C.R., 46' WEST OF CURB FACE, 11' NORTH OF BURGER KING, SET IN THE EASTERLY CORNER OF 6' X 8' TRANSFORMER PAD

GG-113

Grove

Park

#### **MONUMENT PHOTO**

#### **CONTEXT PHOTO (SOUTHEAST)**





**LOCATION DATA** 

#### **ELEVATION DATA**

33.508 Latitude: 33.7824176

Level Date: 2012 Longitude: -118.0295144

Adjustment Date: 2012 Datum: NAD83 OCS 2007.00 EPOCH

#### **MISC DATA AND NOTES**

1973 Name: Notes:

1973 (NGVD29) Elv:

Destroyed:

Elevation:



DATUM: NAVD-88 (GG2012 ADJ)

GG-114

**BENCHMARK: GG-115** 

#### **MONUMENT DATA**

Description: 2 1/2" BRONZE DISK

Stamping: CITY OF GARDEN GROVE

**BENCHMARK** 

Center Mark: PUNCH IN TRIANGLE

Date: 12/29/2011

By: BH/KDM

#### Location:

**CONTEXT MAP** 

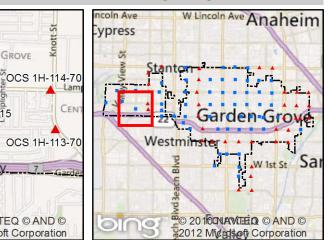
WEST GARDEN GROVE

GG-115

© 2010 NAVTEQ © AND ©

2012 Microsoft Corporation

**LOCATOR MAP** 




NORTHEAST QUADRANT OF SPRINGDALE AVE. & STANFORD AVE., 24' NORTH OF E.C.R., 4' EAST OF EAST CURB FACE, IN NORTH END OF 22' X 8' CATCH BASIN

#### **MONUMENT PHOTO**

### **CONTEXT PHOTO (SOUTH)**





**LOCATION DATA** 

#### **ELEVATION DATA**

34.862

33.7779057 Latitude:

Level Date: 2012

Longitude: -118.0199079

Adjustment Date: 2012

Datum: NAD83 OCS 2007.00 EPOCH

#### MISC DATA AND NOTES

1973 Name: Notes:

1973 (NGVD29) Elv:

Destroyed:

Elevation:



DATUM: NAVD-88 (GG2012 ADJ)

**BENCHMARK: GG-116** 

## **MONUMENT DATA**

Description: HEX BAR IN WELL

Stamping:

Center Mark: NONE

Date: 12/29/2011

By: BH/KDM

Location:

OCS 1H-115-70 GG-109

**CONTEXT MAP** 

39 OCS 1H-114-70 GG-116 Lampson Ave OCS 1H-113-70 GG,117

© 2010 NAVTEQ © AND © 2012 Microsoft Corporation

W Lincoln Ave Anaheim ncoln Ave ypress © 2010 NAVITED © AND © 2012 Microsoft Corporation

**LOCATOR MAP** 

C.L. INTERSECTION OF WESTERN AVE. & LAMPSON AVE.

#### **MONUMENT PHOTO**

#### **CONTEXT PHOTO (NORTH)**



**LOCATION DATA** 

-118.0014401

#### **ELEVATION DATA**

50.053

2012

33.7810521 Latitude:

2012 Adjustment Date: Datum: NAD83 OCS 2007.00 EPOCH

#### MISC DATA AND NOTES

Longitude:

1973 Name: GG-G-9-64 Notes:

48.186 1973 (NGVD29) Elv:

Destroyed:

Elevation:

Level Date:



DATUM: NAVD-88 (GG2012 ADJ)

**BENCHMARK:** 

**GG-117** 

#### **MONUMENT DATA**

Description: 2 3/4" BRONZE DISK

Stamping: CITY G.G. BM

Center Mark: NONE

Date: 12/29/2011

By: BH/KDM

#### Location:

39 OCS 1H-114-70 GG-116 CENTRAL INDUSTR OCS 1H-113-70 GG-117 © 2010 NAVTEQ © AND © 2012 Microsoft Corporation

**CONTEXT MAP** 



**LOCATOR MAP** 

NORTHEAST QUADRANT OF WESTERN AVE. & PARK DR., 176' NORTH OF THE C.L. OF PARK DR., 33' EAST OF THE C.L. OF WESTERN AVE., 1' BEHIND CURB FACE

#### **MONUMENT PHOTO**



#### **CONTEXT PHOTO (NORTH)**



**LOCATION DATA** 

#### **ELEVATION DATA**

33.7773751

Elevation: 53.639 Latitude:

Level Date: 2012 Longitude: -118.0012922

Adjustment Date: 2012 Datum: NAD83 OCS 2007.00 EPOCH

#### MISC DATA AND NOTES

1973 Name: GG-J-10-64 Notes:

51.786 1973 (NGVD29) Elv:

#### Destroyed:



DATUM: NAVD-88 (GG2012 ADJ)

BENCHMARK:

**GG-118** 

#### **MONUMENT DATA**

Description: 2 1/2" BRONZE DISK

Stamping: CITY OF GARDEN GROVE

**BENCHMARK** 

Center Mark: PUNCH IN TRIANGLE

Date: 12/29/2011

By: BH/KDM

#### Location:

OCS 1H-114-70 GG-116

CENTRAL INDUSTRIA OCS 1H-113-70 GG-117

GG-118 GG-133

© 2010 NAMTEQ © AND © 2012 Microsoft Corporation

**CONTEXT MAP** 



**LOCATOR MAP** 

NORTHWEST QUADRANT OF GARDEN GROVE BLVD. & WESTERN AVE., 7' NORTH OF B.C.R., 4' WEST OF CURB FACE, SET IN SOUTHWEST CORNER OF A 9' X 4' CATCH BASIN

#### **MONUMENT PHOTO**

# 118

### **CONTEXT PHOTO (SOUTH)**



#### **ELEVATION DATA**

LOCATION DATA

Elevation: 51.435 Latitude: 33.7739711

Level Date: 2012 Longitude: -118.0014826

Adjustment Date: 2012 Datum: NAD83 OCS 2007.00 EPOCH

#### **MISC DATA AND NOTES**

1973 Name: Notes:

1973 (NGVD29) Elv:

Destroyed:



DATUM: NAVD-88 (GG2012 ADJ)

**BENCHMARK:** 

**GG-119** 

#### **MONUMENT DATA**

Description: 2 3/4" BRONZE DISK

Stamping: CITY G.G. BM

Center Mark: NONE

Date: 12/29/2011

By: BH/KDM

#### Location:

□GG-107 OCS 1G-137-69 GG-119 Chapman Ave OCS 1G-163-05

**CONTEXT MAP** 



**LOCATOR MAP** 

NORTHWEST QUADRANT OF CHAPMAN AVE. & DALE ST., 229' WEST OF THE C.L. OF DALE ST., 43' NORTH OF THE C.L. OF CHAPMAN AVE., 1.5' NORTH OF CURB FACE, 0.1' BELOW FINISH SURFACE

© 2010 NAVTEQ © AND 39 2012 Microsoft Corporation

#### **MONUMENT PHOTO**

#### **CONTEXT PHOTO (EAST)**



#### **ELEVATION DATA**

33.7885405

Elevation: 68.476 Latitude:

Level Date: 2012 Longitude: -117.9848878

Adjustment Date: 2012 Datum: NAD83 OCS 2007.00 EPOCH

#### MISC DATA AND NOTES

1973 Name: GG-E-10-64 Notes:

66.498 1973 (NGVD29) Elv:

Destroyed:



DATUM: NAVD-88 (GG2012 ADJ)

BENCHMARK:

**GG-120** 

#### MONUMENT DATA

Description: HEX BAR IN WELL

Stamping:

Center Mark: NONE

Date: 12/29/2011

By: BH/KDM

Location:

+/- 5' EAST OF THE C.L. INTERSECTION OF GILBERT ST. & CHAPMAN AVE.

OCS 1G-135-69 GG-131

OCS 1G-135-69 GG-131

OCS 1G-135-69 GG-131

Chapman Ave

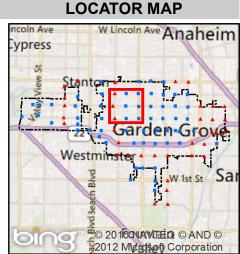
UPTOWN

OCS 1G-135-69 GG-131

GC-130

Campson

© 2010 NAVTEQ © AND © 2012 Microsoft Corporation



#### MONUMENT PHOTO

## **CONTEXT PHOTO (NORTH)**



**LOCATION DATA** 

-117.9674115

#### **ELEVATION DATA**

81.196

Latitude: 33.7885333

Level Date: 2012 Longitude:

Adjustment Date: 2012 Datum: NAD83 OCS 2007.00 EPOCH

#### **MISC DATA AND NOTES**

1973 Name: GG-E-8-64 Notes:

1973 (NGVD29) Elv: 79.232

Destroyed:

Elevation:



DATUM: NAVD-88 (GG2012 ADJ)

**BENCHMARK**:

**GG-121** 

#### MONUMENT DATA

Description: 2 1/2" BRONZE DISK

Stamping: CITY OF GARDEN GROVE

**BENCHMARK** 

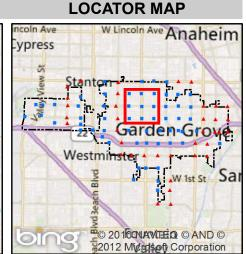
Center Mark: PUNCH IN TRIANGLE

Date: 12/29/2011

By: BH/KDM

#### Location:

GG-120 GG-121 GG-122 GG-131 GG-130 GG-129 GG-129 GG-131 GG-130 GG-129 GG-129 GG-131 GG-130 GG-129 GG



SOUTHEAST QUADRANT OF BROOKHURST ST. & CHAPMAN AVE., 48' EAST OF E.C.R., 1' SOUTH OF CURB FACE, IN NORTHWEST CORNER OF A 9' X 4' CATCH BASIN

2012 Microsoft Corporation

#### **MONUMENT PHOTO**

# 121

#### **CONTEXT PHOTO (WEST)**



**LOCATION DATA** 

#### **ELEVATION DATA**

89.921 Latitude: 33.7884763

Level Date: 2012 Longitude: -117.9582786

Adjustment Date: 2012 Datum: NAD83 OCS 2007.00 EPOCH

#### **MISC DATA AND NOTES**

1973 Name: Notes:

1973 (NGVD29) Elv:

Destroyed:

Elevation:



DATUM: NAVD-88 (GG2012 ADJ)

**BENCHMARK**:

**GG-122** 

#### MONUMENT DATA

Description: 2 3/4" BRONZE DISK

Stamping: CITY OF G.G.

Center Mark: PUNCH

Date: 12/29/2011

By: BH/KDM

Location:

GG-105 GG-104 GG-103

Vickers Dr

GG-121 GG-122 GG-123

Ave

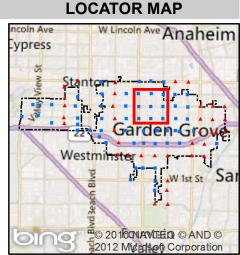
JPTOWN

GG-130 GG-129 GG-128

Lar Jon Ave

2012 Microsoft Corporation

**CONTEXT MAP** 



C.L. INTERSECTION OF NUTWOOD AVE. & CHAPMAN AVE., DOWN 1.1' IN WELL

#### **MONUMENT PHOTO**

### **CONTEXT PHOTO (NORTH)**



#### **ELEVATION DATA**

LOCATION DATA

Elevation: 95.887 Latitude: 33.7886317

Level Date: 2012 Longitude: -117.9499487

Adjustment Date: 2012 Datum: NAD83 OCS 2007.00 EPOCH

#### **MISC DATA AND NOTES**

1973 Name: Notes: 1973 MONUMENT WAS HEX BAR IN WELL. FOUND BRASS CAP.

Destroyed:



DATUM: NAVD-88 (GG2012 ADJ)

**BENCHMARK:** 

**GG-123** 

#### **MONUMENT DATA**

Description: HEX BAR IN WELL

Stamping:

Center Mark: PUNCH

Date: 12/30/2011

By:

Location:

BH/KDM

GG-104 GG-103 GG-102 Vickers Dr GG-123 GG-124 GG-122 apma Jerry Ln GG-129 GG-128 GG-127 © 2010 NAVTEQ © AND © 2012 Microsoft Corporation

**CONTEXT MAP** 

**LOCATOR MAP** W Lincoln Ave Anaheim ncoln Ave ypress © 2010 NAVITED © AND © 2012 Microsoft Corporation

C.L. INTERSECTION OF CHAPMAN AVE. & EUCLID ST., DOWN 1.3' IN WELL

#### **MONUMENT PHOTO**

### **CONTEXT PHOTO (NORTH)**



#### **ELEVATION DATA**

**LOCATION DATA** 

Elevation: 101.811 33.7886662 Latitude:

Level Date: 2012 Longitude: -117.9411867

2012 Adjustment Date: Datum: NAD83 OCS 2007.00 EPOCH

#### MISC DATA AND NOTES

1973 Name: GG-E-3-64 Notes:

99.832 1973 (NGVD29) Elv:

Destroyed:



DATUM: NAVD-88 (GG2012 ADJ)

BENCHMARK:

**GG-124** 

#### MONUMENT DATA

Description: 2 1/2" BRONZE DISK

Stamping: CITY OF GARDEN GROVE

**BENCHMARK** 

Center Mark: PUNCH IN TRIANGLE

Date: 12/30/2011

By: BH/KDM

#### Location:

GG-103 GG-102 GG-101

Daniel Ave Wilken

GG-124 GG-125

apman Ave

Jerry Ln

GG-127

© 2010 NAVTEQ © AND ©

2012 Microsoft Corporation

GG-126

**CONTEXT MAP** 

Stanton Garden Grove
Westminster

Westminster

Westminster

Wast Sar

**LOCATOR MAP** 

NORTHWEST QUADRANT OF CHAPMAN AVE. & NINTH ST., 48' NORTH OF B.C.R., 4' WEST OF CURB FACE, IN NORTHWEST CORNER 41' X 4' CATCH BASIN

GG-128

#### **MONUMENT PHOTO**

# 124

#### **CONTEXT PHOTO (SOUTH)**



#### **ELEVATION DATA**

LOCATION DATA

Elevation: 108.209 Latitude: 33.7890585

Level Date: 2012 Longitude: -117.9326084

Adjustment Date: 2012 Datum: NAD83 OCS 2007.00 EPOCH

#### **MISC DATA AND NOTES**

1973 Name: Notes:

1973 (NGVD29) Elv:

Destroyed:



DATUM: NAVD-88 (GG2012 ADJ)

**BENCHMARK**:

**GG-125** 

#### MONUMENT DATA

Description: HEX BAR IN WELL

Stamping:

Center Mark: PUNCH

Date: 12/30/2011

By: BH/KDM

Location:

GG-102

GG-101

Wilken Way

GG-124

GG-125

Appman Ave

OCS 1F-168-04

West

Haven

Park

GG-1263

2012 Microsoft Corporation

**CONTEXT MAP** 

Stanton

Stanton

Garden Grove

Westminster

**LOCATOR MAP** 

C.L. INTERSECTION OF CHAPMAN AVE. & WEST ST., DOWN 1.3' IN WELL

#### **MONUMENT PHOTO**

# .1125

#### **CONTEXT PHOTO (NORTH)**



**LOCATION DATA** 

#### **ELEVATION DATA**

113.889 Latitude: 33.7888034

Level Date: 2012 Longitude: -117.9237469

Adjustment Date: 2012 Datum: NAD83 OCS 2007.00 EPOCH

#### **MISC DATA AND NOTES**

1973 Name: GG-E-1-64 Notes:

1973 (NGVD29) Elv: 111.889

Destroyed:

Elevation:



DATUM: NAVD-88 (GG2012 ADJ)

GG-124

apman Ave

GG-127

GG-139 GG-140

Jerry Ln

**BENCHMARK:** 

**GG-126** 

#### **MONUMENT DATA**

Description: 2 3/4" BRONZE DISK

Stamping: CITY G.G. BM

Center Mark: NONE

Date: 12/30/2011

By: BH/KDM

Location:

**CONTEXT MAP** 

GG-125

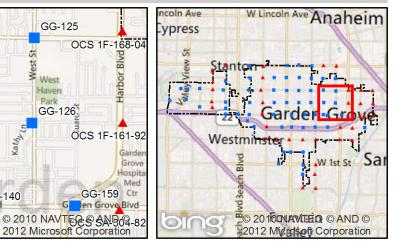
West

Haven

GG-126

GG-159 Ctr

**LOCATOR MAP** 



SOUTHWEST QUADRANT OF LAMPSON AVE. & WEST ST., 1' WEST OF B.C.R., 2' SOUTH OF CURB FACE

#### **MONUMENT PHOTO**

#### **CONTEXT PHOTO (EAST)**



#### **ELEVATION DATA**

Elevation: 104.530 33.7815241 Latitude:

Level Date: 2012 Longitude: -117.9238444

Adjustment Date: 2012 Datum: NAD83 OCS 2007.00 EPOCH

#### MISC DATA AND NOTES

1973 Name: GG-G-2-64 Notes:

102.502 1973 (NGVD29) Elv:

Destroyed:



GG-125

GG-126

DATUM: NAVD-88 (GG2012 ADJ)

GG-123

GG-128

BENCHMARK:

<u>GG-127</u>

#### MONUMENT DATA

Description: 2 3/4" BRONZE DISK

Stamping: CITY G.G. BM

Center Mark: NONE

Date: 12/30/2011

By: BH/KDM

Location:

## **CONTEXT MAP**

Jerry Ln

GG-138 GG-139 GG-140

© 2010 NAVTEQ © AND ©

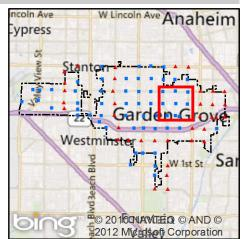
2012 Microsoft Corporation

GG-124

apman Ave

**GG-127** 

#### **LOCATOR MAP**



NORTHEAST QUADRANT OF LAMPSON AVE. & NINTH ST., 24' EAST OF B.C.R., 1.7' NORTH OF CURB FACE, 0.1' BELOW FINISH SURFACE

#### **MONUMENT PHOTO**

#### **CONTEXT PHOTO (WEST)**





#### **ELEVATION DATA**

LOCATION DATA

Elevation: 99.663 Latitude: 33.7816195

Level Date: 2012 Longitude: -117.9321236

Adjustment Date: 2012 Datum: NAD83 OCS 2007.00 EPOCH

#### **MISC DATA AND NOTES**

1973 Name: GG-G-3-64 Notes:

1973 (NGVD29) Elv: 97.694

Destroyed:



DATUM: NAVD-88 (GG2012 ADJ)

**BENCHMARK:** 

**GG-128** 

#### **MONUMENT DATA**

Description: 2 1/2" BRONZE DISK

Stamping: CITY OF GARDEN GROVE

**BENCHMARK** 

Center Mark: PUNCH IN TRIANGLE

Date: 12/30/2011

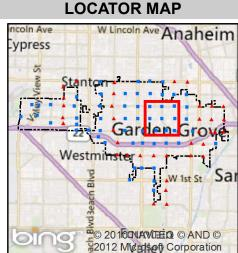
By: BH/KDM

#### Location:

GG-123 GG-122 apma Jerry Ln GG-129 GG-128 GG-127

**CONTEXT MAP** 

GG-124 GG-138 GG-140 © 2010 NAVTEQ © AND © 139 2012 Microsoft Corporation



NORTHWEST QUADRANT OF LAMPSON AVE. & EUCLID ST., AT B.C.R., 1.5' WEST OF CURB FACE, IN SOUTHEAST CORNER OF A 10' X 4' CATCH BASIN

#### **MONUMENT PHOTO**

## **CONTEXT PHOTO (SOUTH)**



**LOCATION DATA** 

#### **ELEVATION DATA**

33.7816149 Latitude:

Elevation: 94.031

Level Date: 2012 Longitude: -117.9412172

Adjustment Date: 2012 Datum: NAD83 OCS 2007.00 EPOCH

#### MISC DATA AND NOTES

1973 Name: Notes:

1973 (NGVD29) Elv:

Destroyed:



GG-137 GG-138

© 2010 NAVTEQ © AND ©

2012 Microsoft Corporation

DATUM: NAVD-88 (GG2012 ADJ)

BENCHMARK:

**GG-129** 

#### MONUMENT DATA

Description: 2 1/2" BRONZE DISK

Stamping: CITY OF GARDEN GROVE

**BENCHMARK** 

Center Mark: PUNCH IN TRIANGLE

Date: 1/5/2012

By: BH/KDM

#### Location:

GG-121 GG-122 GG-123

PTOWN

GG-130 GG-129 GG-128

Lar Son Ave

**CONTEXT MAP** 

Stanton Grove
Westminster
West

**LOCATOR MAP** 

NORTHEAST QUADRANT OF EUCLID ST. & NUTWOOD AVE., 25' EAST OF B.C.R., 6' NORTH OF CURB FACE, IN NORTHWEST CORNER OF A 22' X 6' CATCH BASIN

GG-136

rove Blvd

#### **MONUMENT PHOTO**

# 129

### **CONTEXT PHOTO (WEST)**



#### **ELEVATION DATA**

LOCATION DATA

Elevation: 88.329 Latitude: 33.7814625

Level Date: 2012 Longitude: -117.9495758

Adjustment Date: 2012 Datum: NAD83 OCS 2007.00 EPOCH

#### **MISC DATA AND NOTES**

1973 Name: Notes:

1973 (NGVD29) Elv:

NOLE

Destroyed:



DATUM: NAVD-88 (GG2012 ADJ)

BENCHMARK: **GG-130** 

#### MONUMENT DATA

Description: 2 1/2" BRONZE DISK

Stamping: CITY OF GARDEN GROVE

**BENCHMARK** 

Center Mark: PUNCH IN TRIANGLE

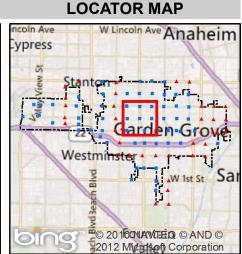
Date: 1/5/2012

By: BH/KDM

Location:

# GG-120 Chapman Ave UPTOWN GG-131 GG-130 GG-129 Stanford Ave GG-135 GG-136 Garden Grove Blvd © 2010 NAVTEQ © AND ©

**CONTEXT MAP** 



NORTHEAST QUADRANT OF LAMPSON AVE. & BROOKHURST ST., 15' EAST OF B.C.R., 1' NORTH OF CURB FACE, IN SOUTHEAST CORNER OF A 16' X 4' CATCH BASIN

2012 Microsoft Corporation

#### **MONUMENT PHOTO**

# 5 130

#### **CONTEXT PHOTO (WEST)**



**LOCATION DATA** 

#### **ELEVATION DATA**

85.727

2012

Latitude: 33.7814108

Longitude: -117.9582302

Adjustment Date: 2012

Datum: NAD83 OCS 2007.00 EPOCH

#### **MISC DATA AND NOTES**

1973 Name:

Notes:

1973 (NGVD29) Elv:

Destroyed:

Elevation:

Level Date:



GG-121

UPTOWN

DATUM: NAVD-88 (GG2012 ADJ)

OCS 1G-163-05 GG-120

OCS 1G-135-69 GG-131

OCS 1G-147-70 GG-135

School

Park

**BENCHMARK:** 

**GG-131** 

#### **MONUMENT DATA**

Description: 2 3/4" BRONZE DISK

Stamping: CITY G.G. BM

Center Mark: NONE

Date: 1/5/2012

By: BH/KDM

Location:

#### **CONTEXT MAP**

Chapman Ave

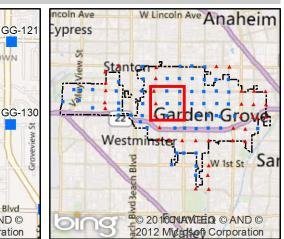
Stanford Ave

© 2010 NAVTEQ © AND ©

2012 Microsoft Corporation

Garden Grove Blvd

#### **LOCATOR MAP**



NORTHEAST QUADRANT OF LAMPSON AVE. & GILBERT ST., 42' EAST OF B.C.R., 1.5' NORTH OF CURB FACE

#### **MONUMENT PHOTO**

#### **CONTEXT PHOTO (WEST)**





#### **ELEVATION DATA**

77.081 33.7813125 Latitude:

Level Date: 2012 Longitude: -117.9670203

Adjustment Date: 2012 Datum: NAD83 OCS 2007.00 EPOCH

#### MISC DATA AND NOTES

1973 Name: GG-G-7-64 Notes:

75.119 1973 (NGVD29) Elv:

Destroyed:

Elevation:



DATUM: NAVD-88 (GG2012 ADJ)

**BENCHMARK:** 

**GG-132** 

# **MONUMENT DATA**

Description: 2 3/4" BRONZE DISK

Stamping: CITY G.G. BM

Center Mark: NONE

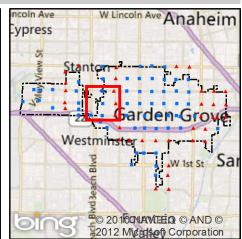
Date: 1/5/2012

By: BH/KDM

#### Location:

GG-119 Chapman Ave OCS 1G-163-05 GG-132 OCS 1G-135-69 Kore/GG-134 Gard Grove Blvd © 2010 NAVTE& \$ 147-70 2012 Microsoft Corporation

**CONTEXT MAP** 



**LOCATOR MAP** 

SOTHWEST QUADRANT OF LAMPSON AVE. & DALE ST., 29.5' WEST OF B.C.R., 1.8' SOTH OF CURB FACE, 0.2' **BELOW FINISH SURFACE** 

# **MONUMENT PHOTO**



# **CONTEXT PHOTO (EAST)**



**LOCATION DATA** 

# **ELEVATION DATA**

33.7810638

Elevation: 65.789 Latitude:

Level Date: 2012 Longitude: -117.9843296

Adjustment Date: 2012 Datum: NAD83 OCS 2007.00 EPOCH

# MISC DATA AND NOTES

1973 Name: GG-G-8-64 Notes:

63.836 1973 (NGVD29) Elv:

Destroyed:



DATUM: NAVD-88 (GG2012 ADJ)

BENCHMARK: **GG-133** 

Description: 2 1/2" BRONZE DISK

Stamping: CITY OF GARDEN GROVE

**MONUMENT DATA** 

**BENCHMARK** 

Center Mark: PUNCH IN TRIANGLE

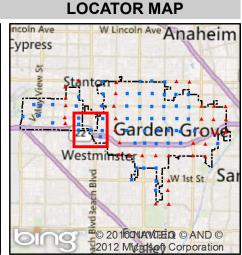
Date: 1/5/2012

By: BH/KDM

Location:

# GG-116 GG-132 DUSTRIAL GG-117 GG-134 GG-134 GG-147 GG-147 © 2010 NAVIEQ © AND © 2012 Microsoft Corporation

**CONTEXT MAP** 



NORTHWEST QUADRANT OF BEACH BLVD. & GARDEN GROVE BLVD., 10' NORTH OF B.C.R., 1.5' WEST OF CURB FACE, IN NORTHEAST CORNER OF A 8' X 4' CATCH BASIN

# **MONUMENT PHOTO**

# 133

# **CONTEXT PHOTO (SOUTH)**



# **ELEVATION DATA**

53.533

Latitude: 33.7740327

Level Date: 2012

Longitude: -117.9929814

Adjustment Date: 2012

Datum: NAD83 OCS 2007.00 EPOCH

# **MISC DATA AND NOTES**

1973 Name:

Elevation:

Notes:

1973 (NGVD29) Elv:

Destroyed:



DATUM: NAVD-88 (GG2012 ADJ)

BENCHMARK: **GG-134** 

# MONUMENT DATA

Description: 2 3/4" BRONZE DISK

Stamping: CITY G.G. BM

Center Mark: NONE

Date: 1/5/2012

By: BH/KDM

#### Location:

GG-132

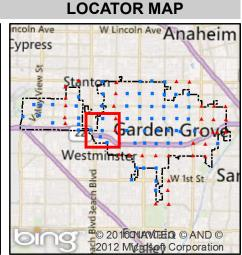
GG-132

GG-135-69

GG-134

GG-147

GG-



NORTHWEST QUADRANT OF GARDEN GROVE BLVD. & JEFFERSON ST., 43.5' NORTH OF THE C.L. OF GARDEN GROVE BLVD., 25' WEST OF THE C.L. OF THE C.L. JEFFERSON PRODUCED, 1.5' NORTH OF CURB FACE

### **MONUMENT PHOTO**

# **CONTEXT PHOTO (EAST)**



# **ELEVATION DATA**

**LOCATION DATA** 

Elevation: 58.299 Latitude: 33.7739714

Level Date: 2012 Longitude: -117.9845326

Adjustment Date: 2012 Datum: NAD83 OCS 2007.00 EPOCH

# **MISC DATA AND NOTES**

1973 Name: GG-J-8-68 Notes:

1973 (NGVD29) Elv: 56.355

# Destroyed:



DATUM: NAVD-88 (GG2012 ADJ)

**BENCHMARK: GG-135** 

# **MONUMENT DATA**

Description: 2 3/4" BRONZE DISK

Stamping: CITY G.G. BM

Center Mark: NONE

Date: 1/5/2012

By: BH/KDM

Location:

# **CONTEXT MAP**

Stanford Ave

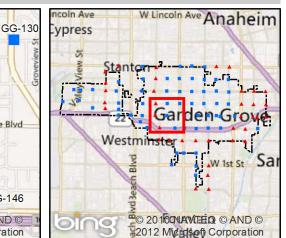
Garden Grove Blvd

GG-146

OCS 1G-135-69 GG-131

OCS 1G-147-70 GG-135

# **LOCATOR MAP**



NORTHWEST QUADRANT OF GARDEN GROVE BLVD. & GILBERT ST., 5' WEST OF E.C.R., 1.5' NORTH OF CURB **FACE** 

OCS 1G-159-99

© 2010 NAVTEQ 2012 Microsoft Corporation

Trask Ave

# **MONUMENT PHOTO**

# **CONTEXT PHOTO (EAST)**





### **ELEVATION DATA**

33.7740890 Latitude:

Elevation: 72.431

Level Date: 2012 Longitude: -117.9672253

Adjustment Date: 2012 Datum: NAD83 OCS 2007.00 EPOCH

# MISC DATA AND NOTES

1973 Name: GG-J-7-72 Notes:

70.470 1973 (NGVD29) Elv:

Destroyed:



DATUM: NAVD-88 (GG2012 ADJ)

BENCHMARK:

**GG-136** 

# MONUMENT DATA

Description: 2 1/2" BRONZE DISK

Stamping: CITY OF GARDEN GROVE

**BENCHMARK** 

Center Mark: PUNCH IN TRIANGLE

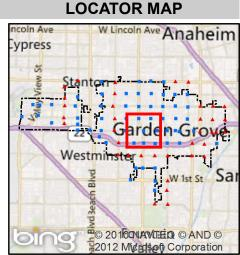
Date: 1/5/2012

By: BH/KDM

Location:

# GG-130 GG-129 Stanford Ave GG-136 GG-145 GG-146 GG-146 GG-146 GG-145 GG-146 GG-146

**CONTEXT MAP** 



NORTHEAST QUADRANT OF GARDEN GROVE BLVD. & BROOKHURST ST., 23' EAST OF B.C.R., 1.5' NORTH OF CURB FACE, IN SOUTHWEST CORNER OF A 6' X 5' EDISON VAULT

2012 Microsoft Corporation

# **MONUMENT PHOTO**

# **CONTEXT PHOTO (WEST)**



LOCATION DATA

-117.9547412

# **ELEVATION DATA**

81.500

2012

Latitude: 33.7741708

Longitude:

Adjustment Date: 2012 Datum: NAD83 OCS 2007.00 EPOCH

# **MISC DATA AND NOTES**

1973 Name: Notes:

1973 (NGVD29) Elv:

Destroyed:

Elevation:

Level Date:



DATUM: NAVD-88 (GG2012 ADJ)

**BENCHMARK: GG-137** 

# **MONUMENT DATA**

Description: 2 1/2" BRONZE DISK

Stamping: CITY OF GARDEN GROVE

**BENCHMARK** 

Center Mark: PUNCH IN TRIANGLE

Date: 1/5/2012

By: BH/KDM

#### Location:

GG-128 GG-129 GG-137 GG-138 GG-136 **Brookhurst St** 

**GG-144** 

2010 NAVTEQ @ AND @

2012 Microsoft Corporation

**CONTEXT MAP** 



**LOCATOR MAP** 

NORTHWEST QUADRANT OF GARDEN GROVE BLVD. & NELSON ST., 13' NORTH OF B.C.R., 1.5' WEST OF CURB FACE, IN NORTHEAST CORNER OF A 5' X 4' CATCH BASIN

GG-145

# **MONUMENT PHOTO**



# **CONTEXT PHOTO (SOUTH)**



**LOCATION DATA** 

# **ELEVATION DATA**

83.927

33.7744015 Latitude:

GG-143

Trask

Level Date: 2012 Longitude: -117.9452910

Adjustment Date: 2012 Datum: NAD83 OCS 2007.00 EPOCH

# MISC DATA AND NOTES

1973 Name: Notes:

1973 (NGVD29) Elv:

Destroyed:

Elevation:



GG-127

Paloma Ave

2012 Microsoft Corporation

DATUM: NAVD-88 (GG2012 ADJ)

GG-129

**GG-137** 

**BENCHMARK:** 

**GG-138** 

# **MONUMENT DATA**

Description: 2 1/2" BRONZE DISK

Stamping: CITY OF GARDEN GROVE

**BENCHMARK** 

Center Mark: PUNCH IN TRIANGLE

Date: 1/5/2012

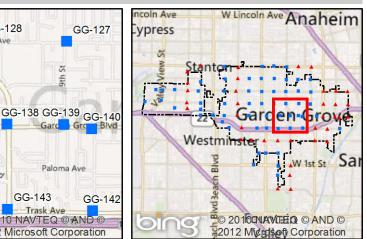
By: BH/KDM

#### Location:

**CONTEXT MAP** 

GG-128

**LOCATOR MAP** 



NORTHWEST QUADRANT OF GARDEN GROVE BLVD. & EUCLID ST., 9' NORTH OF B.C.R., 5' WEST OF CURB FACE, IN SOUTHWEST CORNER OF A 5' X 5' CATCH BASIN

### **MONUMENT PHOTO**

# **CONTEXT PHOTO (SOUTH)**





# **ELEVATION DATA**

**LOCATION DATA** 

Elevation: 86.115 33.7744657 Latitude:

Level Date: 2012 Longitude: -117.9381142

Adjustment Date: 2012 Datum: NAD83 OCS 2007.00 EPOCH

# MISC DATA AND NOTES

1973 Name: Notes:

1973 (NGVD29) Elv:

Destroyed:



DATUM: NAVD-88 (GG2012 ADJ)

BENCHMARK:

**GG-139** 

# **MONUMENT DATA**

Description: 2 3/4" BRONZE DISK

Stamping: CITY G.G. BM

Center Mark: NONE

Date: 1/5/2012

By: BH/KDM

#### Location:

GG-128 GG-127 GG-126
Lar on Ave

GG-138 GG-139 GG-140
Gard Grd Blvd

**CONTEXT MAP** 



**LOCATOR MAP** 

NORTHWEST QUADRANT OF GARDEN GROVE BLVD. & NINTH ST., 23' NORTH OF B.C.R., IN SOUTHEAST CORNER OF A 20' X 4' CATCH BASIN

2010 NAVTEQ QAND ©

2012 Microsoft Corporation

GG-143

# **MONUMENT PHOTO**

# 139

# **CONTEXT PHOTO (SOUTH)**



**LOCATION DATA** 

# **ELEVATION DATA**

00 7745404

Elevation: 91.229 Latitude: 33.7745104

Level Date: 2012 Longitude: -117.9322934

Adjustment Date: 2012 Datum: NAD83 OCS 2007.00 EPOCH

# **MISC DATA AND NOTES**

1973 Name: GG-J-12-72 Notes:

1973 (NGVD29) Elv: 89.280

# Destroyed:



GG-126

GG-159

DATUM: NAVD-88 (GG2012 ADJ)

GG-128

on Ave

BENCHMARK: **GG-140** 

# MONUMENT DATA

Description: 2 3/4" BRONZE DISK

Stamping: CITY G.G. BM

Center Mark: NONE

Date: 1/5/2012

By: BH/KDM

Location:

# GG-127

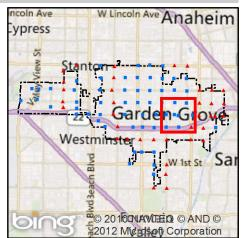
GG-138 GG-139 GG-140 Gard Green Blvd

Paloma Ave

GG-143

Trask Ave

# **LOCATOR MAP**



SOUTHWEST QUADRANT OF GARDEN GROVE BLVD. & NEWHOPE ST., 6' WEST OF B.C.R., 2' SOUTH OF CURB FACE

GG-142

© 2010 NAVIEOCO AND 60-92

2012 Microsoft Corporation

# **MONUMENT PHOTO**

# **CONTEXT PHOTO (EAST)**





# **ELEVATION DATA**

93.432 Latitude: 33.7741780

Level Date: 2012 Longitude: -117.9294112

Adjustment Date: 2012 Datum: NAD83 OCS 2007.00 EPOCH

# **MISC DATA AND NOTES**

1973 Name: GG-J-2-69 Notes:

1973 (NGVD29) Elv: 91.461

Destroyed:

Elevation:



DATUM: NAVD-88 (GG2012 ADJ)

OCS SA-304-82 OCS SA-185-70

OCS SA-222-70

**BENCHMARK:** 

**GG-141** 

# **MONUMENT DATA**

Description: 2 3/4" BRONZE DISK

Stamping: CITY G.G. BM

Center Mark: NONE

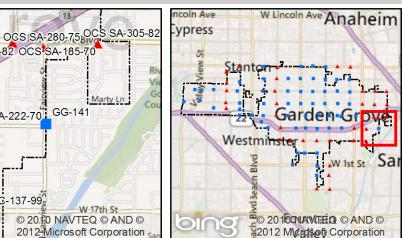
Date: 1/5/2012

By: BH/KDM

Location:

### **CONTEXT MAP**

# **LOCATOR MAP**



NORTHEAST QUADRANT OF FAIRVIEW ST. & TRASK AVE., 9' NORTH OF E.C.R., 1.5' EAST OF CURB FACE

© 20.10 NAVTEQ © AND ©

2012 Microsoft Corporation

# **MONUMENT PHOTO**

# **CONTEXT PHOTO (SOUTH)**





#### **ELEVATION DATA**

104.087 33.7673298 Latitude:

Level Date: 2012 Longitude: -117.9028060

Adjustment Date: 2012 Datum: NAD83 OCS 2007.00 EPOCH

# MISC DATA AND NOTES

1973 Name: GG-L-1-64 Notes:

102.218 1973 (NGVD29) Elv:

Destroyed:

Elevation:



DATUM: NAVD-88 (GG2012 ADJ)

**BENCHMARK:** 

**GG-142** 

# **MONUMENT DATA**

Description: 2 3/4" BRONZE DISK

Stamping: CITY G.G. BM

Center Mark: NONE

Date: 1/5/2012

By: BH/KDM

Location:

# **CONTEXT MAP**

GG-142

\_@12010 NAVTEQ © AND ©

2012 Microsoft Corporation

GG-138 GG-139 GG-140

-Garc Gro Blvo

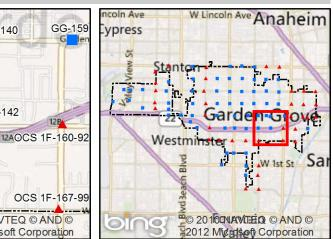
Paloma Ave

OCS 1C-136-99

GG-143

- Trask Ave

# **LOCATOR MAP**



NORTHWEST QUADRANT OF TRASK AVE. & NEWHOPE ST., 10' SOUTH OF B.C.R., 1.3' WEST OF CURB FACE

# **MONUMENT PHOTO**

# **CONTEXT PHOTO (SOUTH)**





# **ELEVATION DATA**

87.664

33.7671648 Latitude:

Level Date: 2012 Longitude: -117.9291682

Adjustment Date: 2012 Datum: NAD83 OCS 2007.00 EPOCH

# MISC DATA AND NOTES

1973 Name: GG-L-3-70 Notes:

85.897 1973 (NGVD29) Elv:

Destroyed:

Elevation:



DATUM: NAVD-88 (GG2012 ADJ)

BENCHMARK:

**GG-143** 

# **MONUMENT DATA**

Description: 2 1/2" BRONZE DISK

Stamping: CITY OF GARDEN GROVE

**BENCHMARK** 

Center Mark: PUNCH IN TRIANGLE

Date: 1/5/2012

By: BH/KDM

#### Location:

GG-144 GG-143 GG-142

Trask Ave

11 11 11

OCS 1C-136-99

2012 Microsoft Corporation

**CONTEXT MAP** 

Stanton

Stanton

Garcien Grove

Westminster

Westminster

Westminster

Westminster

Westminster

Westminster

Westminster

Wastrie Corporation

**LOCATOR MAP** 

NORTHWEST QUADRANT OF TRASK AVE. & EUCLID ST., 9' NORTH OF B.C.R., 4' WEST OF CURB FACE, IN SOUTHWEST CORNER 8' X 4' CATCH BASIN

OCS 1C-112-69

# **MONUMENT PHOTO**

# A STATE OF THE PARTY OF THE PAR

# **CONTEXT PHOTO (SOUTH)**



# **ELEVATION DATA**

LOCATION DATA

Elevation: 82.610 Latitude: 33.7671744

Level Date: 2012 Longitude: -117.9379347

Adjustment Date: 2012 Datum: NAD83 OCS 2007.00 EPOCH

# **MISC DATA AND NOTES**

1973 Name: Notes:

1973 (NGVD29) Elv:

Destroyed:



DATUM: NAVD-88 (GG2012 ADJ)

BENCHMARK:

**GG-144** 

**LOCATOR MAP** 

# MONUMENT DATA

Description: HEX BAR IN WELL

Stamping:

Center Mark: PUNCH

Date: 1/5/2012

By: BH/KDM

Location:

GG-136 GG-137 GG-138

Vd

Vd

VG

GG-137 GG-138

GG-143 GG-143

Trask Ave

Trast

OCS 1C-111-69

OCS 1C-112-69

© 2010 NAVTEQ @ AND 39-99

2012 Microsoft Corporation

estininster Ave

**CONTEXT MAP** 

Stanton

Garden Grove

Westminster

Westminster

Westminster

Westminster

Wastest Sa

C.L. INTERSECTION OF TRASK AVE. & BENTON ST., DOWN 1.0' IN WELL

# **MONUMENT PHOTO**



# **CONTEXT PHOTO (EAST)**



**LOCATION DATA** 

# **ELEVATION DATA**

75.377

Latitude: 33.7668590

Level Date: 2012

Longitude: -117.9463092

Adjustment Date: 2012

Datum: NAD83 OCS 2007.00 EPOCH

# **MISC DATA AND NOTES**

1973 Name: Notes:

1973 (NGVD29) Elv:

Destroyed:

Elevation:



DATUM: NAVD-88 (GG2012 ADJ)

**BENCHMARK**:

**GG-145** 

# MONUMENT DATA

Description: 2 1/2" BRONZE DISK

Stamping: CITY OF GARDEN GROVE

**BENCHMARK** 

Center Mark: PUNCH IN TRIANGLE

Date: 1/5/2012

By: BH/KDM

### Location:

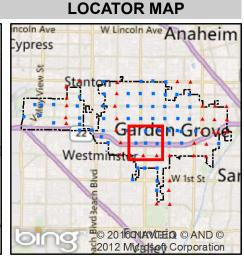
GG-146 GG-145 GG-144

Trask Ave

OCS 1C-139-05 OCS 1C-111-69

West inster Ave

2012 Microsoft Corporation



NORTHEAST QUADRANT OF TRASK AVE. & BROOKHURST ST., 43' EAST OF B.C.R., 2' NORTH OF CURB FACE, IN WEST END OF A 12' X 5' CATCH BASIN

#### MONUMENT PHOTO

# 145

# **CONTEXT PHOTO (WEST)**



**LOCATION DATA** 

# **ELEVATION DATA**

71.848

Latitude: 33.7668926

Level Date: 2012

Longitude: -117.9545669

Adjustment Date: 2012

Datum: NAD83 OCS 2007.00 EPOCH

# **MISC DATA AND NOTES**

1973 Name:

Notes:

1973 (NGVD29) Elv:

Destroyed:

Elevation:



GG-136

Trask Ave

DATUM: NAVD-88 (GG2012 ADJ)

GG-135

OCS 1G-159-99

Grove

**BENCHMARK:** 

**GG-146** 

# **MONUMENT DATA**

Description: 2 3/4" BRONZE DISK

Stamping: CITY G.G. BM

Center Mark: NONE

Date: 1/5/2012

By: BH/KDM

Location:

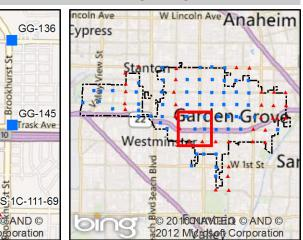
**CONTEXT MAP** 

Garden Grove Blvd

**GG-146** 

2012 Microsoft Corporation

**LOCATOR MAP** 



NORTHWEST QUADRANT OF TRASK AVE. & DONEGAL ST., 0.7' WEST OF E.C.R., 1.7' NORTH OF CURB FACE

# **MONUMENT PHOTO**

# CONTEXT PHOTO (EAST)





# **ELEVATION DATA**

**LOCATION DATA** 

Elevation: 69.557 33.7668046 Latitude:

Level Date: 2012 Longitude: -117.9614596

Adjustment Date: 2012 Datum: NAD83 OCS 2007.00 EPOCH

# MISC DATA AND NOTES

1973 Name: GG-L-8-64 Notes:

67.607 1973 (NGVD29) Elv:

Destroyed:



DATUM: NAVD-88 (GG2012 ADJ)

KOREAGG-134

GG-148

Gard Grove Blvd

GG-133

**BENCHMARK: GG-147** 

# **MONUMENT DATA**

Description: 2 3/4" BRONZE DISK

Stamping: CITY G.G. BM

Center Mark: NONE

Date: 1/6/2012

By: BH/KDM

#### Location:

**CONTEXT MAP** 

GG-1

© 2010 NAVTEQ © AND ©

2012 Microsoft Corporation

**LOCATOR MAP** 




NORTHWEST QUADRANT OF TRASK AVE. & NEWL& ST., 3' SOUTH OF B.C.R., 1.3' WEST OF CURB FACE, IN DIRT, LEVEL WITH TOP OF CURB

Liberty

# **MONUMENT PHOTO**

# **CONTEXT PHOTO (SOUTH)**





LOCATION DATA

# **ELEVATION DATA**

33.7667831

Elevation: 56.026 Latitude:

Level Date: 2012 Longitude: -117.9812430

Adjustment Date: 2012 Datum: NAD83 OCS 2007.00 EPOCH

# MISC DATA AND NOTES

1973 Name: GG-L-13-64 Notes:

54.059 1973 (NGVD29) Elv:

Destroyed:



DATUM: NAVD-88 (GG2012 ADJ)

BENCHMARK:

**GG-148** 

# MONUMENT DATA

Description: 2 3/4" BRONZE DISK

Stamping: CITY G.G. BM

Center Mark: NONE

Date: 1/6/2012

By: BH/KDM

#### Location:

SOUTHEAST QUADRANT OF MONROE ST. & CENTRAL AVE., 91' EAST OF E.C.R., 1.8' SOUTH OF CURB FACE, IN BRICK WALKWAY, 0.1' BELOW FINISH SURFACE

# **MONUMENT PHOTO**

# 148

# **CONTEXT PHOTO (WEST)**



# **ELEVATION DATA**

**LOCATION DATA** 

Elevation: 55.170 Latitude: 33.7701547

Level Date: 2012 Longitude: -117.9858654

Adjustment Date: 2012 Datum: NAD83 OCS 2007.00 EPOCH

# **MISC DATA AND NOTES**

1973 Name: GG-L-14-64 Notes:

1973 (NGVD29) Elv: 53.207

# Destroyed:



DATUM: NAVD-88 (GG2012 ADJ)

BENCHMARK:

**GG-149** 

# MONUMENT DATA

Description: 2 3/4" BRONZE DISK

Stamping: CITY G.G. BM

Center Mark: NONE

Date: 1/6/2012

By: BH/KDM

#### Location:

CONTEXT MAP



Stanton
Stanton
Garden-Grove

Westminster

Westminste

NORTHEAST QUADRANT OF BOLSA AVE. & BUSHARD ST., 9' NORTH OF E.C.R., 1.8' EAST OF CURB FACE, IN NORTHWEST CORNER OF A 9' X 4' CATCH BASIN

#### **MONUMENT PHOTO**

# 149

# **CONTEXT PHOTO (SOUTH)**



#### **ELEVATION DATA**

LOCATION DATA

Elevation: 48.007 Latitude: 33.7451351

Level Date: 2012 Longitude: -117.9634442

Adjustment Date: 2012 Datum: NAD83 OCS 2007.00 EPOCH

# **MISC DATA AND NOTES**

1973 Name: GG-R-2-64 Notes:

1973 (NGVD29) Elv: 45.964

Destroyed:



GG-150 GG-151

© 2010 NAVTEQ © AND ©

2012 Microsoft Corporation

Parkilew Ave

DATUM: NAVD-88 (GG2012 ADJ)

**BENCHMARK:** 

**GG-150** 

# **MONUMENT DATA**

Description: 2 3/4" BRONZE DISK

Stamping: CITY G.G. BM

Center Mark: NONE

Date: 1/6/2012

By: BH/KDM

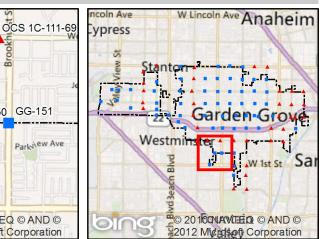
#### Location:

**CONTEXT MAP** 

OCS 1C-139-05

Jennrich Ave

**LOCATOR MAP** 



SOUTHEAST QUADRANT OF HAZARD AVE. & CORK ST., 12' NORTH OF B.C.R., 1.5' EAST OF CURB FACE, IN GRASS PARKWAY LEVEL WITH TOP OF CURB

Bolsa Ave

# **MONUMENT PHOTO**

# **CONTEXT PHOTO (EAST)**





# **ELEVATION DATA**

58.886

33.7520760 Latitude:

Level Date: 2012 Longitude: -117.9596078

Adjustment Date: 2012 Datum: NAD83 OCS 2007.00 EPOCH

# MISC DATA AND NOTES

1973 Name: GG-P-4-64

56.916 1973 (NGVD29) Elv:

Notes:

# Destroyed:

Elevation:



DATUM: NAVD-88 (GG2012 ADJ)

OCS 1C-139-05

**BENCHMARK:** 

**GG-151** 

# **MONUMENT DATA**

Description: HEX BAR IN WELL

Stamping:

Center Mark: PUNCH

Date: 1/6/2012

By: BH/KDM

Location:

**CONTEXT MAP** 

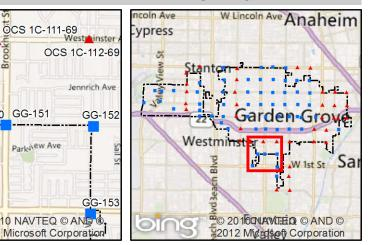
GG-150 GG-151

Parkitew Ave

© 2010 NAVTEQ © AND ®

2012 Microsoft Corporation

**LOCATOR MAP** 



C.L. INTERSECTION OF BROOKHURST ST. & HAZARD AVE., DOWN 1.3' IN WELL

# **MONUMENT PHOTO**

# **CONTEXT PHOTO (NORTH)**





# **ELEVATION DATA**

**LOCATION DATA** 

Elevation: 57.277 33.7522281 Latitude:

Level Date: 2012 Longitude: -117.9548981

Adjustment Date: 2012 Datum: NAD83 OCS 2007.00 EPOCH

# MISC DATA AND NOTES

1973 Name: GG-P-3-64 Notes:

55.313 1973 (NGVD29) Elv:

Destroyed:



DATUM: NAVD-88 (GG2012 ADJ)

OCS 1C-111-69

GG-151

Parkilew Ave

**BENCHMARK:** 

**GG-152** 

# **MONUMENT DATA**

Description: 2 3/4" BRONZE DISK

Stamping: CITY G.G. BM

Center Mark: NONE

Date: 1/6/2012

By: BH/KDM

#### Location:

**CONTEXT MAP** 

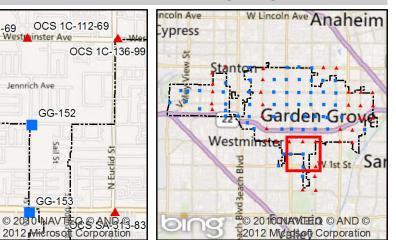
Jennrich Ave

GG-152

GG-153

OCS 1C-112-69

# **LOCATOR MAP**



SOUTHEAST QUADRANT OF WARD ST. & TRASK AVE., 1.4' EAST OF E.C.R., 1.4' SOUTH OF CURB FACE, IN GRASS PARKWAY LEVEL WITH TOP OF CURB

# **MONUMENT PHOTO**



# **CONTEXT PHOTO (WEST)**



**LOCATION DATA** 

# **ELEVATION DATA**

62.143 33.7522156 Latitude:

Level Date: 2012 Longitude: -117.9459313

Adjustment Date: 2012 Datum: NAD83 OCS 2007.00 EPOCH

# MISC DATA AND NOTES

1973 Name: GG-P-2-64 Notes:

60.211 1973 (NGVD29) Elv:

Destroyed:

Elevation:



OCS SA-223-70

© 2019 NAVTEQ © AND ©

2012 Microsoft Corporation

DATUM: NAVD-88 (GG2012 ADJ)

**BENCHMARK**:

**GG-153** 

# MONUMENT DATA

Description: 2 1/2" BRONZE DISK

Stamping: CITY OF GARDEN GROVE

**BENCHMARK** 

Center Mark: PUNCH IN TRIANGLE

Date: 1/6/2012

By: BH/KDM

#### Location:

GG-151 GG-152

Parkivew Ave GG-153

GG-153

GG-153

**CONTEXT MAP** 

Stanton - Garden Grove
Westminster - V 1st St. Sal

**LOCATOR MAP** 

SOUTHEAST QUADRANT OF BOLSA AVE. & WARD ST., 25' SOUTH OF B.C.R., 4' EAST OF CURB FACE, IN SOUTH END OF A 20' X 4' CATCH BASIN

# **MONUMENT PHOTO**

# 153

# **CONTEXT PHOTO (NORTH)**



**LOCATION DATA** 

# **ELEVATION DATA**

55.437

Latitude: 33.7447040

Level Date: 2012 Longitude: -117.9460521

Adjustment Date: 2012 Datum: NAD83 OCS 2007.00 EPOCH

# **MISC DATA AND NOTES**

1973 Name: Notes:

1973 (NGVD29) Elv:

Destroyed:

Elevation:



DATUM: NAVD-88 (GG2012 ADJ)

BENCHMARK:

**GG-154** 

# **MONUMENT DATA**

Description: 2 1/2" BRONZE DISK

Stamping: CITY OF GARDEN GROVE

**BENCHMARK** 

Center Mark: PUNCH IN TRIANGLE

Date: 1/6/2012

By: BH/KDM

#### Location:

GG-153 OCS SA-313-83 GG-154 OCS SA-223-70

OCS FV-70-70 OCS FV-66-70

© 2010 NAWTEQ © AND

2012 Microsoft Corporation

**CONTEXT MAP** 



**LOCATOR MAP** 

NORTHWEST QUADRANT OF WARD ST. & NOTTINGHAM AVE., 113' NORTH OF B.C.R., 8' WEST OF CURB FACE, IN TOP OF HEADWALL OF FLOOD CONTROL CHANNEL

# **MONUMENT PHOTO**



# **CONTEXT PHOTO (SOUTH)**



# **ELEVATION DATA**

**LOCATION DATA** 

Elevation: 50.512 Latitude: 33.7390693

Level Date: 2012 Longitude: -117.9462161

Adjustment Date: 2012 Datum: NAD83 OCS 2007.00 EPOCH

# **MISC DATA AND NOTES**

1973 Name: Notes:

1973 (NGVD29) Elv:

Destroyed:



DATUM: NAVD-88 (GG2012 ADJ)

**BENCHMARK:** 

**GG-155** 

# **MONUMENT DATA**

Description: 2 1/2" BRONZE DISK

Stamping: CITY OF GARDEN GROVE

**BENCHMARK** 

Center Mark: PUNCH IN TRIANGLE

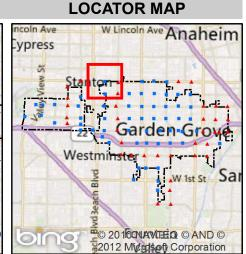
Date: 1/26/2012

BH/KDM By:

Location:

# GG-155 nton 39 OCS 1G-148-74 □GG-107 © 2010 NAVTEX ® AND 36-69 2012 Microsoft Corporation

**CONTEXT MAP** 



SOUTHWEST QUADRANT OF DALE ST. & KATELLA AVE., 41' WEST OF B.C.R., 2' SOUTH OF CURB FACE, EAST END OF 11' X 4' CATCH BASIN

### **MONUMENT PHOTO**

# **CONTEXT PHOTO (EAST)**



**LOCATION DATA** 

# **ELEVATION DATA**

33.8028501 Latitude:

Elevation: 71.774

Level Date: 2012 Longitude: -117.9848277

Adjustment Date: 2012 Datum: NAD83 OCS 2007.00 EPOCH

# MISC DATA AND NOTES

1973 Name: Notes:

1973 (NGVD29) Elv:

Destroyed:



DATUM: NAVD-88 (GG2012 ADJ)

**BENCHMARK**:

**GG-156** 

# MONUMENT DATA

Description: 2 1/2" BRONZE DISK

Stamping: CITY OF GARDEN GROVE

**BENCHMARK** 

Center Mark: PUNCH IN TRIANGLE

Date: 1/26/2012

By: BH/KDM

#### Location:

Pacific Ave

GG-156

GG-158

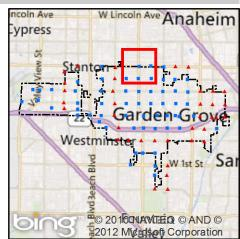
GG-106

GG-105

GG-104

© 2010 NAVTEQ © AND © 2012 Microsoft Corporation

**CONTEXT MAP** 



**LOCATOR MAP** 

NORTHEAST QUADRANT OF BROOKHURST ST. & KATELLA AVE., 28' EAST OF B.C.R., 2' NORTH OF CURB FACE, IN EAST END OF A 22' X 4' CATCH BASIN

# **MONUMENT PHOTO**



# **CONTEXT PHOTO (WEST)**



# **ELEVATION DATA**

**LOCATION DATA** 

Elevation: 97.036 Latitude: 33.8033247

Level Date: 2012 Longitude: -117.9584800

Adjustment Date: 2012 Datum: NAD83 OCS 2007.00 EPOCH

# **MISC DATA AND NOTES**

1973 Name: Note

1973 (NGVD29) Elv:

Notes:

Destroyed:



DATUM: NAVD-88 (GG2012 ADJ)

**BENCHMARK:** 

**GG-157** 

# **MONUMENT DATA**

Description: 2 1/2" BRONZE DISK

Stamping: CITY OF GARDEN GROVE

**BENCHMARK** 

Center Mark: PUNCH IN TRIANGLE

Date: 1/26/2012

BH/KDM By:

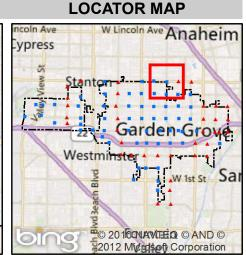
Location:

# GG-158 GG-157 OCS 1B-103-04 GG-104 GG-102 GG-103

10 NAVTEQ © AND ©

2012 Microsoft Corporation

**CONTEXT MAP** 



NORTHEAST QUADRANT OF KATELLA AVE. & EUCLID ST., 2' EAST OF B.C.R., 3' NORTH OF CURB FACE, IN NORTHWEST CORNER OF A 15' X 4' CATCH BASIN

# **MONUMENT PHOTO**



# **CONTEXT PHOTO (WEST)**



**LOCATION DATA** 

# **ELEVATION DATA**

33.8033353 Latitude:

Elevation: 112.921

Level Date: 2012 Longitude: -117.9410969

Adjustment Date: 2012 Datum: NAD83 OCS 2007.00 EPOCH

# **MISC DATA AND NOTES**

1973 Name: Notes:

1973 (NGVD29) Elv:

Destroyed:



DATUM: NAVD-88 (GG2012 ADJ)

**BENCHMARK**:

**GG-158** 

# MONUMENT DATA

Description: 2 1/2" BRONZE DISK

Stamping: CITY OF GARDEN GROVE

**BENCHMARK** 

Center Mark: PUNCH IN TRIANGLE

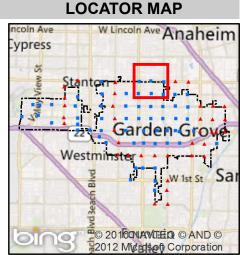
Date: 1/26/2012

By: BH/KDM

Location:

# GG-156 GG-158 GG-157 W Katella Avo W Katella Ave GG-105 GG-104 GG-103 © 2010 NAVTEQ © AND © 2012 Microsoft Corporation


**CONTEXT MAP** 



NORTHWEST QUADRANT OF KATELLA AVE. & NUTWOOD ST., 65' NORTH OF B.C.R., 3' WEST OF CURB FACE, IN NORTH END OF A 22' X 4' CATCH BASIN

# **MONUMENT PHOTO**

# **CONTEXT PHOTO (SOUTH)**



# **ELEVATION DATA**

Elevation: 104.400

Level Date: 2012

Adjustment Date: 2012

# **LOCATION DATA**

Latitude: 33.8035454

Longitude: -117.9502098

Datum: NAD83 OCS 2007.00 EPOCH

# **MISC DATA AND NOTES**

1973 Name: Notes:

1973 (NGVD29) Elv:

Destroyed:



DATUM: NAVD-88 (GG2012 ADJ)

**BENCHMARK**:

**GG-159** 

# **MONUMENT DATA**

Description: 2 1/2" BRONZE DISK

Stamping: CITY OF GARDEN GROVE

**BENCHMARK** 

Center Mark: PUNCH IN TRIANGLE

Date: 2/6/2012

By: BH/KDM

#### Location:

**CONTEXT MAP** 



**LOCATOR MAP** 

NORTHEAST QUADRANT OF GARDEN GROVE BLVD. & HARBOR BLVD., 104' EAST OF B.C.R., 4' NORTH OF CURB FACE, IN NORTHWEST CORNER OF A 22' X 4' CATCH BASIN

2012 Microsoft Corpo

GG-142

### **MONUMENT PHOTO**

# The state of the s

# **CONTEXT PHOTO (WEST)**



**LOCATION DATA** 

# **ELEVATION DATA**

102.774 Latitude: 33.7745092

Level Date: 2012 Longitude: -117.9193272

Adjustment Date: 2012 Datum: NAD83 OCS 2007.00 EPOCH

# **MISC DATA AND NOTES**

1973 Name: Notes:

1973 (NGVD29) Elv:

Destroyed:

Elevation:



DATUM: NAVD-88 (GG2012 ADJ)

**BENCHMARK:** OCS 1B-103-04

# **MONUMENT DATA**

Description: 3 3/4" OCS ALUMINUM

DISK

Stamping: 1B-103-04

Center Mark: NONE

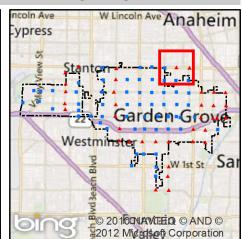
Date: 1/26/2012

By: BH/KDM

#### Location:

Disne GG-157 OCS 1B-104-04 OCS 1B-103-04

**CONTEXT MAP** 



**LOCATOR MAP** 

IN THE NORTHEASTERLY COR. OF A 21.5 BY 4.5 FT. CONC. CATCH BASIN. MON. IS LOCATED IN THE NORTHWESTERLY COR. OF THE INT. OF KATELLA AVE. & NINTH ST., 105 FT. NORTHERLY OF THE CL OF KATELLA & 21 FT. WESTERLY OF THE CL OF NINTH.

GG-103

# **MONUMENT PHOTO**



# **CONTEXT PHOTO (SOUTH)**



**LOCATION DATA** 

### **ELEVATION DATA**

33.8035254 Latitude:

GG-101

2012 Microsoft Corporation

Elevation: 121.661

Level Date: 2012 Longitude: -117.9327806

Adjustment Date: 2012 Datum: NAD83 OCS 2007.00 EPOCH

# **MISC DATA AND NOTES**

1973 Name: Notes:

1973 (NGVD29) Elv:

Destroyed:



DATUM: NAVD-88 (GG2012 ADJ)

**BENCHMARK:** OCS 1B-104-04

### **MONUMENT DATA**

Description: 3 3/4" OCS ALUMINUM

DISK

Stamping: 1B-104-04

Center Mark: NONE

Date: 1/26/2012

By: BH/KDM

#### Location:

Disneyland Disneyland Resort

**CONTEXT MAP** 



2012 Microsoft Corporation

**LOCATOR MAP** W Lincoln Ave Anaheim ncoln Ave ypress

C 2010 NAVIED C AND C

2012 Microsoft Corporation

IN THE SOUTHEASTERLY COR. OF A 7.3 FT. BY 4.5 FT. CONC. CATCH BASIN. MON. IS LOCATED IN THE NORTHEASTERLY COR. OF THE INT. OF KATELLA AVE. & WEST ST. 58 FT. NORTHERLY OF THE CL OF KATELLA AVE. & 102 FT. EASTERLY OF THE CL OF WEST ST.

# **MONUMENT PHOTO**



# **CONTEXT PHOTO (WEST)**



**LOCATION DATA** 

# **ELEVATION DATA**

126.945 33.8034775 Latitude:

Level Date: 2012 Longitude: -117.9236641

Adjustment Date: 2012 Datum: NAD83 OCS 2007.00 EPOCH

# **MISC DATA AND NOTES**

1973 Name: Notes:

1973 (NGVD29) Elv:

# Destroyed:

Elevation:



OCS 1B-74-69

Katella Ave

2012 Microsoft Corporation

Stanton 39

DATUM: NAVD-88 (GG2012 ADJ)

Cerritos Ave

OCS 1H-143-90

BENCHMARK: OCS 1B-74-69

### **MONUMENT DATA**

Description: 3 3/4" OCS ALUMINUM

DISK

Stamping: 1B-74-69

Center Mark: NONE

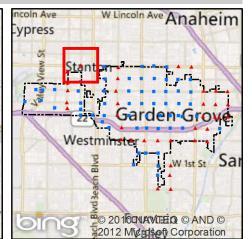
Date: 3/22/2012

By: BH/KDM

#### Location:

**CONTEXT MAP** 

**LOCATOR MAP** 



IN THE NORTHWESTERLY COR. OF A 15 FT. BY 8 FT. CONC. CATCH BASIN. MON. IS LOCATED IN THE NORTHEASTERLY COR. OF THE INT. OF WESTERN AVE. & KATELLA AVE., 34.5 FT. EASTERLY OF THE CL OF WESTERN AVE. & 145 FT. NORTHERLY OF THE CL OF KATELLA.

# **MONUMENT PHOTO**

# **CONTEXT PHOTO (SOUTH)**





# **ELEVATION DATA**

**LOCATION DATA** 

Elevation: 59.200 Latitude: 33.8032073

Level Date: 2012 Longitude: -118.0018146

Adjustment Date: 2012 Datum: NAD83 OCS 2007.00 EPOCH

# **MISC DATA AND NOTES**

1973 Name: Notes:

1973 (NGVD29) Elv:

Destroyed:



DATUM: NAVD-88 (GG2012 ADJ)

GG-146

OCS 1C-139-05

**BENCHMARK:** OCS 1C-111-69

### **MONUMENT DATA**

Description: 3 3/4" OCS ALUMINUM

DISK

Stamping: 1C-111-69

Center Mark: NONE

Date: 1/26/2012

By: BH/KDM

#### Location:

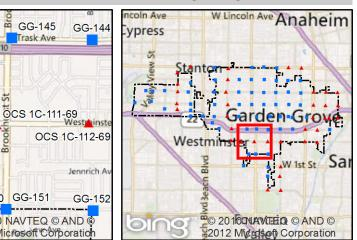
**CONTEXT MAP** 

GG-145

Trask Ave

Jennrich A

**LOCATOR MAP** 



TOP OF A 6 IN. BY 6 IN. CONC. POST. MON. IS LOCATED IN THE SOUTHWEST COR. OF THE INT. OF BROOKHURST ST. & WESTMINSTER AVE., 293 FT. WESTERLY OF THE CL OF BROOKHURST ST. & 43 FT. SOUTHERLY OF THE CL OF WESTMINSTER AVE.

GG-150 GG-151

2010 NAVTEQ @ AND @ 2012 Microsoft Corporation

# **MONUMENT PHOTO**

# **CONTEXT PHOTO (EAST)**





**LOCATION DATA** 

# **ELEVATION DATA**

67.927

33.7594154 Latitude:

Level Date: 2012 Longitude: -117.9559569

Adjustment Date: 2012 Datum: NAD83 OCS 2007.00 EPOCH

# **MISC DATA AND NOTES**

1973 Name: Notes:

1973 (NGVD29) Elv:

Destroyed:

Elevation:



DATUM: NAVD-88 (GG2012 ADJ)

GG-145

GG-151

Trask Ave

BENCHMARK: **OCS 1C-112-69** 

### **MONUMENT DATA**

Description: 3 3/4" OCS ALUMINUM

DISK

Stamping: 1C-112-69

Center Mark: NONE

Date: 1/26/2012

By: BH/KDM

#### Location:

**CONTEXT MAP** 

OCS 1C-111-69 OCS 1C-112-69

Jennrich Ave

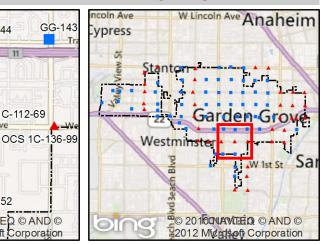
GG-152

© 2010 NAVTED © AND ©

Ave2012 Microsoft Corporation

GG-144

**LOCATOR MAP** 



IN THE NORTHWEST COR. OF A 6 FT. BY 4 FT. CONC. CATCH BASIN. MON. IS LOCATED IN THE NORTHEAST COR. OF THE INT. OF BOWEN ST. & WESTMINSTER AVE., 290 FT. EASTERLY OF THE CL OF BOWEN ST. & 42 FT. NORTHERLY OF THE CL OF WESTMINSTER AVE.

# **MONUMENT PHOTO**

# **CONTEXT PHOTO (WEST)**





**LOCATION DATA** 

# **ELEVATION DATA**

70.005

Latitude: 33.7597162

Level Date: 2012 Longitude: -117.9465262

Adjustment Date: 2012 Datum: NAD83 OCS 2007.00 EPOCH

# **MISC DATA AND NOTES**

1973 Name: Notes:

1973 (NGVD29) Elv:

Destroyed:

Elevation:



DATUM: NAVD-88 (GG2012 ADJ)

GG-144

OCS 1C-112-69

Jennrich Ave

GG-152

BENCHMARK: **OCS 1C-136-99** 

# **MONUMENT DATA**

Description: 1 1/2" BRONZE DISK

Stamping: CSA BM 81-242

Center Mark: NONE

Date: 1/26/2012

By: BH/KDM

#### Location:

**CONTEXT MAP** 

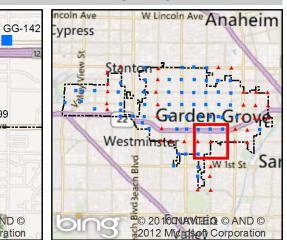
GG-143

Trask Ave

OCS 1C-136-99

© 2010 NAVTEQ © AND © 2012 Microsoft Corporation

**LOCATOR MAP** 



ON TOP OF THE NORTHWEST COR. OF A 4' X 22' CONC. CATCH BASIN. MON. IS LOCATED IN THE NORTHEAST COR. OF THE INT. OF WESTMINSTER AVE. & EUCLID ST., 53 FT. NORTH OF THE CL OF WESTMINSTER AVE., 215 FT. EAST OF THE CL OF EUCLID ST.

# **MONUMENT PHOTO**

# **CONTEXT PHOTO (WEST)**





# **ELEVATION DATA**

74.594

Latitude: 33.7597960

Level Date: 2012 Longitude: -117.9372432

Adjustment Date: 2012 Datum: NAD83 OCS 2007.00 EPOCH

# **MISC DATA AND NOTES**

1973 Name: Notes:

1973 (NGVD29) Elv:

Destroyed:

Elevation:



DATUM: NAVD-88 (GG2012 ADJ)

OCS 1F-160-92

OCS 1F-167-99

**BENCHMARK:** OCS 1C-137-99

# **MONUMENT DATA**

Description: 3 3/4" OCS ALUMINUM

DISK

Stamping: 1C-137-99

Center Mark: NONE

Date: 1/26/2012

By: BH/KDM

#### Location:

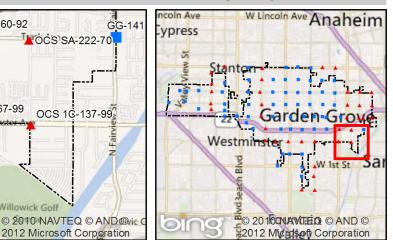
**CONTEXT MAP** 

TOCS SA-222-70

OCS 10-137-99

2012 Microsoft Corporation

# **LOCATOR MAP**



ON TOP OF THE NORTHWEST COR. OF A 4 FT. BY 8 FT. CONC. CATCH BASIN. MON. IS LOCATED IN THE SOUTHEAST PORTION OF THE INT. OF WESTMINSTER AVE. & CLINTON ST., 30' SOUTH OF THE CL OF WESTMINSTER AVE., 40' EAST OF THE CL OF CLINTON ST.

# **MONUMENT PHOTO**

# **CONTEXT PHOTO (WEST)**





# **ELEVATION DATA**

90.935

33.7597113 Latitude:

Level Date: 2012 Longitude: -117.9113967

Adjustment Date: 2012 Datum: NAD83 OCS 2007.00 EPOCH

# **MISC DATA AND NOTES**

1973 Name: Notes:

1973 (NGVD29) Elv:

Destroyed:

Elevation:



GG-146

DATUM: NAVD-88 (GG2012 ADJ)

**BENCHMARK:** OCS 1C-139-05

### **MONUMENT DATA**

Description: 3 3/4" OCS ALUMINUM

DISK

Stamping: 1C-139-05

Center Mark: NONE

Date: 1/26/2012

By: BH/KDM

#### Location:

**CONTEXT MAP** 

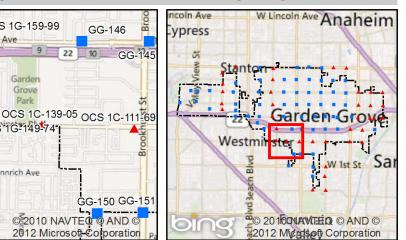
OCS 1G-159-99

Grove

DCS 1G-149-74

Jennrich Ave

**LOCATOR MAP** 



IN THE SOUTHWESTERLY COR. OF A 25.0 FT BY 4.5 FT. CONC. CATCH BASIN. MON. IS LOCATED IN THE NORTHEASTERLY COR. OF THE INT. OF WESTMINSTER AVE. & SWAN/DEODARA ST., 108 FT. EASTERLY OF THE CL OF SWAN/DEODARA & 29 FT. NORTHERLY OF THE CL OF WESTMINSTER.


© 2010 NAVTEO

2012 Microsoft-Corporation

# **MONUMENT PHOTO**

# **CONTEXT PHOTO (WEST)**





**LOCATION DATA** 

#### **ELEVATION DATA**

58.734

33.7595809 Latitude:

Level Date: 2012 Longitude: -117.9654138

Adjustment Date: 2012 Datum: NAD83 OCS 2007.00 EPOCH

# **MISC DATA AND NOTES**

1973 Name: Notes:

1973 (NGVD29) Elv:

Destroyed:

Elevation:



GG-159 Ctr

len Grove Blvd

OCS 1F-160-92

2012 Microsoft Corporation

OCS SA-304-82

OCS SA-222-70

DATUM: NAVD-88 (GG2012 ADJ)

GG-140

GG-142

BENCHMARK: OCS 1F-160-92

#### MONUMENT DATA

Description: 3 3/4" OCS ALUMINUM

DISK

Stamping: 1F-160-92

Center Mark: NONE

Date: 1/26/2012

By: BH/KDM

#### Location:

**CONTEXT MAP** 

#### **LOCATOR MAP**



IN THE SOUTHWEST COR. OF A 6 FT. BY 4 FT. CONC. CATCH BASIN. MON. IS LOCATED IN THE NORTHEAST COR. OF THE INT. OF TRASK AVE. & HARBOR BLVD., 72 FT. NORTHERLY OF THE CL OF TRASK AVE. & 52 FT. EASTERLY OF THE CL OF HARBOR BLVD.

#### **MONUMENT PHOTO**

## **CONTEXT PHOTO (SOUTH)**





#### **ELEVATION DATA**

LOCATION DATA

Elevation: 92.747 Latitude: 33.7672905

Level Date: 2012 Longitude: -117.9201864

Adjustment Date: 2012 Datum: NAD83 OCS 2007.00 EPOCH

#### **MISC DATA AND NOTES**

1973 Name: Notes:

1973 (NGVD29) Elv:

Destroyed:



OCS 1F-168-04

OCS 1F-161-92

Garden Grove

DATUM: NAVD-88 (GG2012 ADJ)

GG-125

GG-126

**BENCHMARK:** OCS 1F-161-92

#### MONUMENT DATA

Description: 3 3/4" OCS ALUMINUM

DISK

Stamping: 1F-161-92

Center Mark: NONE

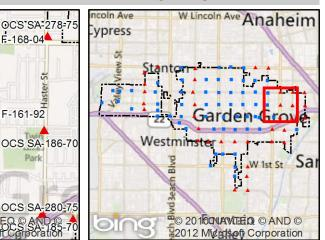
Date: 1/26/2012

By: BH/KDM

#### Location:

**CONTEXT MAP** 

**LOCATOR MAP** 




IN THE SOUTHEASTERLY COR. OF A 4 FT. BY 10 FT. CONC. CATCH BASIN. MON. IS LOCATED IN THE NORTHEASTERLY COR. OF THE INT. OF LAMPSON AVE. & HARBOR BLVD., 92 FT. EASTERLY OF THE CL OF HARBOR BLVD. & 25 FT. NORTHERLY OF THE CL OF LAMPSON AVE.

GG-159 Ctr en Grove Blvd

#### **MONUMENT PHOTO**

## **CONTEXT PHOTO (WEST)**





#### **ELEVATION DATA**

111.988

33.7817097 Latitude:

Level Date: 2012 Longitude: -117.9145330

Adjustment Date: 2012 Datum: NAD83 OCS 2007.00 EPOCH

#### **MISC DATA AND NOTES**

1973 Name: Notes:

1973 (NGVD29) Elv:

Destroyed:

Elevation:



OCS 1F-160-92

© 2010 NAVTEQ © AND © 2012 Microsoft Corporation

DATUM: NAVD-88 (GG2012 ADJ)

GG-142

**BENCHMARK:** OCS 1F-167-99

#### MONUMENT DATA

Description: 3 3/4" OCS ALUMINUM

DISK

Stamping: 1F-167-99

Center Mark: NONE

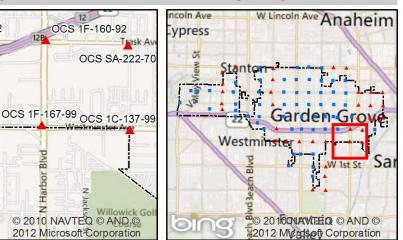
Date: 1/26/2012

By: BH/KDM

#### Location:

**CONTEXT MAP** 

**LOCATOR MAP** 



ON TOP OF THE SOUTHWEST COR. OF A 4 FT. BY 8 FT. CONC. CATCH BASIN. MON. IS LOCATED IN THE NORTHWEST PORTION OF THE INT. OF HARBOR BLVD. & WESTMINSTER AVE., 60' WEST OF THE CL OF HARBOR BLVD. & 65' NORTH OF THE CL OF WESTMINSTER AVE.

#### **MONUMENT PHOTO**

### **CONTEXT PHOTO (SOUTH)**





**LOCATION DATA** 

#### **ELEVATION DATA**

87.063 33.7600063 Latitude:

Level Date: 2012 Longitude: -117.9204416

Adjustment Date: 2012 Datum: NAD83 OCS 2007.00 EPOCH

#### **MISC DATA AND NOTES**

1973 Name: Notes:

1973 (NGVD29) Elv:

Destroyed:

Elevation:



OCS SA-278-75

OCS 1F-168-04

OCS 1F-161-92

© 2010 WAYSTETS @ 74ND ©

2012 Microsoft Corporation

DATUM: NAVD-88 (GG2012 ADJ)

GG-101

Wilken Way

**GG-125** 

West

GG-126

BENCHMARK: **OCS 1F-168-04** 

#### **MONUMENT DATA**

Description: 3 3/4" OCS ALUMINUM

DISK

Stamping: 1F-168-04

Center Mark: NONE

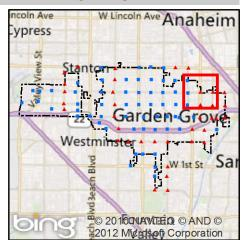
Date: 1/26/2012

By: BH/KDM

#### Location:

**CONTEXT MAP** 

**LOCATOR MAP** 




IN THE NORTHWESTERLY COR. OF AN 11.0 FT. BY 3.0 FT. CONC. CATCH BASIN. MON. IS LOCATED IN THE NORTHEASTERLY COR. OF THE INT. OF HARBOR BLVD. & CHAPMAN AVE., 228 FT. NORTHERLY OF THE CL OF CHAPMAN & 35 FT. EASTERLY OF MEDIAN CENTER ALONG HARBOR.

#### **MONUMENT PHOTO**

## **CONTEXT PHOTO (SOUTH)**





#### **ELEVATION DATA**

2007.11011.27

Elevation: 120.032 Latitude: 33.7895057

Level Date: 2012 Longitude: -117.9147365

Adjustment Date: 2012 Datum: NAD83 OCS 2007.00 EPOCH

#### **MISC DATA AND NOTES**

1973 Name: Notes:

1973 (NGVD29) Elv:

Destroyed:



DATUM: NAVD-88 (GG2012 ADJ)

GG-119

GG-132

Dale

OREAGG-134 Grove Blvd

Chapman Ave

**BENCHMARK:** OCS 1G-135-69

#### MONUMENT DATA

Description: 3 3/4" OCS ALUMINUM

DISK

Stamping: 1G-135-69

Center Mark: NONE

Date: 1/5/2012

By: BH/KDM

#### Location:

**CONTEXT MAP** 

School

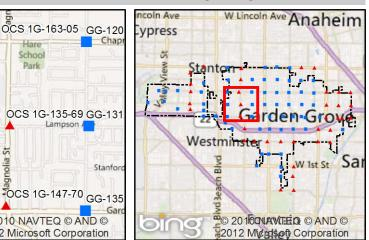
Park

OCS 1G-135-69 GG-131

© 2010 NAVTEQ © AND © 2012 Microsoft Corporation

Stanfo

**LOCATOR MAP** 



TOP OF A 6 IN. BY 6 IN. CONC. POST. MON. IS LOCATED IN THE NORTHEASTERLY COR. OF THE INT. OF MAGNOLIA ST. & LAMPSON AVE., 66 FT. EASTERLY OF THE CL OF MAGNOLIA & 35 FT. NORTHERLY OF THE CL OF LAMPSON.

### **MONUMENT PHOTO**

## **CONTEXT PHOTO (WEST)**





**LOCATION DATA** 

### **ELEVATION DATA**

33.7812985 Latitude:

Elevation: 73.615

Level Date: 2012 Longitude: -117.9751389

Adjustment Date: 2012 Datum: NAD83 OCS 2007.00 EPOCH

#### **MISC DATA AND NOTES**

1973 Name: Notes:

1973 (NGVD29) Elv:

Destroyed:



Joyzelle Dr

2012 Microsoft Corporation

DATUM: NAVD-88 (GG2012 ADJ)

GG-155

**□**GG-107

**BENCHMARK:** OCS 1G-137-69

#### MONUMENT DATA

Description: 3 3/4" OCS ALUMINUM

DISK

Stamping: 1G-137-69

Center Mark: NONE

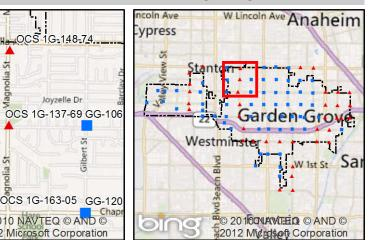
Date: 1/26/2012

By: BH/KDM

#### Location:

**CONTEXT MAP** 

**LOCATOR MAP** 



IN THE SOUTHWESTERLY COR. OF A 4 FT. BY 22 FT. CONC. CATCH BASIN. MON. IS LOCATED IN THE NORTHEASTERLY COR. OF THE INT. OF MAGNOLIA ST. & ORANGEWOOD AVE., 43 FT. EASTERLY OF THE CL OF MAGNOLIA & 68 FT. NORTHERLY OF THE CL OF ORANGEWOOD.

#### **MONUMENT PHOTO**

# **CONTEXT PHOTO (SOUTH)**





### **ELEVATION DATA**

77.337

33.7959613 Latitude:

Elevation:

Level Date: 2012 Longitude: -117.9754040

Adjustment Date: 2012 Datum: NAD83 OCS 2007.00 EPOCH

#### **MISC DATA AND NOTES**

1973 Name: Notes:

1973 (NGVD29) Elv:

Destroyed:



DATUM: NAVD-88 (GG2012 ADJ)

BENCHMARK: **OCS 1G-147-70** 

#### MONUMENT DATA

Description: 3 3/4" OCS ALUMINUM

DISK

Stamping: 1G-147-70

Center Mark: NONE

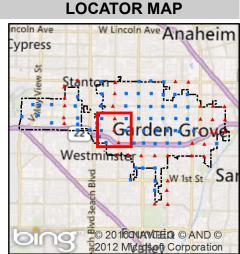
Date: 1/26/2012

By: BH/KDM

#### Location:

GG-132 OCS 1G-135-69 GG-131 Lampson 4 Stanfor Stanfor GG-134 GG-147 OCS 1G-159-99

**CONTEXT MAP** 



TOP OF A 6 IN. BY 6 IN. CONC. POST. MON. IS LOCATED IN THE NORTHWESTERLY COR. OF THE INT. OF GARDEN GROVE BLVD. & MAGNOLIA ST., 142 FT. NORTHERLY OF THE NORTH CURB ALONG GARDEN GROVE BLVD. & 53 WESTERLY OF THE CL OF MAGNOLIA ST.

© 2010 NAVTEQ OAND @

2012 Microsoft Corporation

#### **MONUMENT PHOTO**

### **CONTEXT PHOTO (SOUTH)**



### **ELEVATION DATA**

**LOCATION DATA** 

Elevation: 66.528 Latitude: 33.7744169

Level Date: 2012 Longitude: -117.9754132

Adjustment Date: 2012 Datum: NAD83 OCS 2007.00 EPOCH

#### **MISC DATA AND NOTES**

1973 Name: Notes:

1973 (NGVD29) Elv:

Destroyed:



Pacific Ave

Joyzelle Dr.

© 2010 NAVTEQ © AND © 2012 Microsoft Corporation

DATUM: NAVD-88 (GG2012 ADJ)

**BENCHMARK:** OCS 1G-148-74

#### MONUMENT DATA

Description: 3 3/4" OCS ALUMINUM

DISK

Stamping: 1G-148-74

Center Mark: NONE

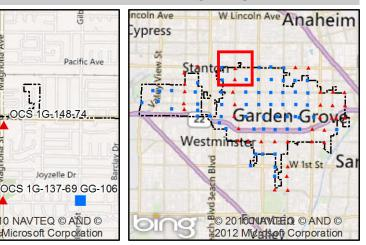
Date: 1/26/2012

By: BH/KDM

#### Location:

**CONTEXT MAP** 

**LOCATOR MAP** 



IN THE NORTHWESTERLY COR. OF A 4 FT. BY 4 FT. CONC. FOOTING FOR A 50 FT. TALL SIGN. MON. IS LOCATED IN THE SOUTHEASTERLY COR. OF THE INT. OF MAGNOLIA ST. & KATELLA AVE., 250 FT. SOUTHERLY OF THE CL OF KATELLA & 69 FT. EASTERLY OF THE CL OF MAGNOLIA.

GG-155

GG-107

#### **MONUMENT PHOTO**

# **CONTEXT PHOTO (EAST)**





### **ELEVATION DATA**

Elevation: 84.733 33.8023846 Latitude:

Level Date: 2012 Longitude: -117.9754089

Adjustment Date: 2012 Datum: NAD83 OCS 2007.00 EPOCH

#### **MISC DATA AND NOTES**

1973 Name:

1973 (NGVD29) Elv:

Notes:

Destroyed:



Grove Park

Jennrich Ave

© 2010 NAVTE@ © AND © 2012 Microsoft Corporation

DATUM: NAVD-88 (GG2012 ADJ)

GG-147

**BENCHMARK:** OCS 1G-149-74

#### MONUMENT DATA

Description: 3 3/4" OCS ALUMINUM

DISK

Stamping: 1G-149-74

Center Mark: NONE

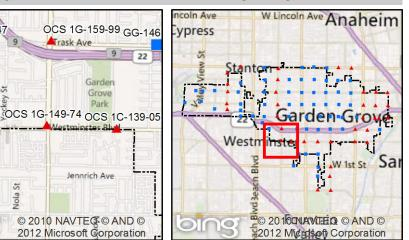
Date: 1/26/2012

By: BH/KDM

#### Location:

**CONTEXT MAP** 

#### **LOCATOR MAP**




IN THE SOUTHEAST COR. OF A 4.5 FT. BY 13 FT. CONC. CATCH BASIN. MON. IS LOCATED IN THE NORTHWEST COR. OF THE INT. OF MAGNOLIA ST. & WESTMINSTER AVE., 43 FT. WESTERLY OF THE CL OF MAGNOLIA ST. & 126 FT. NORTHERLY OF THE CL OF WESTMINSTER AVE.

#### **MONUMENT PHOTO**

### **CONTEXT PHOTO (SOUTH)**





#### **ELEVATION DATA**

**LOCATION DATA** 

Elevation: 55.225 33.7597550 Latitude:

Level Date: 2012 Longitude: -117.9725513

Adjustment Date: 2012 Datum: NAD83 OCS 2007.00 EPOCH

#### **MISC DATA AND NOTES**

1973 Name: Notes:

1973 (NGVD29) Elv:

Destroyed:



DATUM: NAVD-88 (GG2012 ADJ)

TOWN

Grove Blvd

BENCHMARK: **OCS 1G-159-99** 

#### **MONUMENT DATA**

Description: 2 1/2" BRONZE DISK

Stamping: CITY G.G. BM

Center Mark: NONE

Date: 1/6/2012

By: BH/KDM

#### Location:

CONTEXT MAP

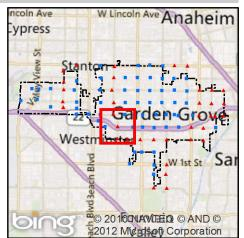
OCS 1G-147-70 GG-135

OCS 1G-159-99 GG-146

OCS 1G-149-74 OCS 1C-139-05

2012 Microsoft Corporation

### **LOCATOR MAP**



SOUTHWESTERLY COR. OF A 5 FT. BY 5 FT. CONC. CATCH BASIN. MON. IS LOCATED IN THE NORTHEASTERLY COR. OF THE INT. OF MAGNOLIA ST. & TRASK AVE., 50 FT. EASTERLY OF THE CL OF MAGNOLIA ST. & 105 FT. NORTHERLY OF THE CL OF TRASK AVE.

#### **MONUMENT PHOTO**

### **CONTEXT PHOTO (SOUTH)**



**LOCATION DATA** 

### **ELEVATION DATA**

62.938

Latitude: 33.7669967

\_\_\_\_\_\_\_

Level Date: 2012 Longitude: -117.9722709

Adjustment Date: 2012 Datum: NAD83 OCS 2007.00 EPOCH

#### **MISC DATA AND NOTES**

1973 Name: Notes:

1973 (NGVD29) Elv:

Destroyed:

Elevation:



DATUM: NAVD-88 (GG2012 ADJ)

**□**GG-107

GG-119

GG-132

**BENCHMARK:** OCS 1G-163-05

#### MONUMENT DATA

Description: 3 3/4" OCS ALUMINUM

DISK

Stamping: 1G-163-05

Center Mark: NONE

Date: 1/26/2012

By: BH/KDM

#### Location:

**CONTEXT MAP** 

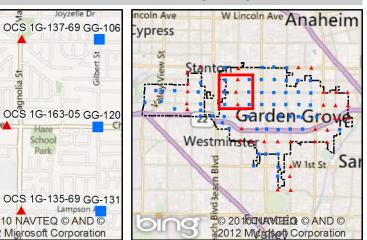
School

© 2010 NAVTEQ © AND ©

2012 Migrosoft Corporation

OCS 1G-135-69 GG-13

**LOCATOR MAP** 



IN THE SOUTHWESTERLY COR. OF A 4 FT. BY 3 FT. UTILITY VAULT. MON. IS LOCATED IN THE NORTHWESTERLY COR. OF THE INT. OF MAC MURRAY ST. & CHAPMAN AVE., 32 FT. NORTHERLY OF THE CL OF MAGNOLIA & 120 FT. WESTERLY OF THE CL OF MAC MURRAY.

#### **MONUMENT PHOTO**

# **CONTEXT PHOTO (EAST)**





### **ELEVATION DATA**

**LOCATION DATA** 

Elevation: 73.998 33.7885596 Latitude:

Level Date: 2012 Longitude: -117.9767674

Adjustment Date: 2012 Datum: NAD83 OCS 2007.00 EPOCH

#### **MISC DATA AND NOTES**

1973 Name: Notes:

1973 (NGVD29) Elv:

Destroyed:



DATUM: NAVD-88 (GG2012 ADJ)

EST GARDEN GROVE

GG-115

**BENCHMARK:** OCS 1H-113-70

#### MONUMENT DATA

Description: 3 3/4" OCS ALUMINUM

DISK

Stamping: 1H-113-70

Center Mark: NONE

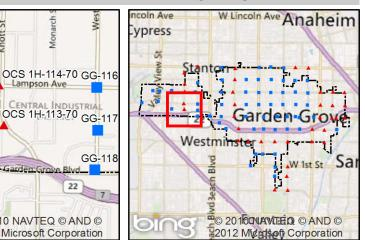
Date: 1/26/2012

By: BH/KDM

#### Location:

**CONTEXT MAP** 

**LOCATOR MAP** 



IN THE SOUTHEASTERLY COR. OF A 3.5 FT. BY 8.5 FT. CONC. CATCH BASIN. MON. IS LOCATED IN THE SOUTHWESTERLY COR. OF THE INT. OF KNOTT AVE. & STANFORD AVE., 33.5 FT. WESTERLY OF THE CL OF KNOTT & 72.5 FT. SOUTHERLY OF THE CL OF STANFORD.

© 2010 NAVTEQ © AND ©

2012 Microsoft Corporation

#### MONUMENT PHOTO

### CONTEXT PHOTO (NORTH)





**LOCATION DATA** 

-118.0109123

### **ELEVATION DATA**

45.447

2012

33.7776881 Latitude:

Adjustment Date: 2012 Datum: NAD83 OCS 2007.00 EPOCH

#### MISC DATA AND NOTES

Longitude:

1973 Name: Notes:

1973 (NGVD29) Elv:

Destroyed:

Elevation:

Level Date:



DATUM: NAVD-88 (GG2012 ADJ)

H OF KATELLA GG-110

VEST GARDEN GROVE

GG-115

uard Ave

**BENCHMARK:** OCS 1H-114-70

#### MONUMENT DATA

Description: 3 3/4" OCS ALUMINUM

DISK

Stamping: 1H-114-70

Center Mark: NONE

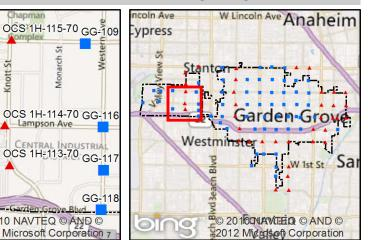
Date: 12/29/2011

By: BH/KDM

#### Location:

**CONTEXT MAP** 

#### **LOCATOR MAP**



TOP OF A 6 IN. BY 6 IN. CONC. POST. MON. IS LOCATED IN THE NORTHWESTERLY COR. OF THE INT. OF KNOTT AVE. & LAMPSON AVE., 86 FT. WESTERLY OF THE CL OF KNOTT & 33 FT. NORTHERLY OF THE CL OF LAMPSON.

© 2010 NAVTEQ © AND ©

2012 Microsoft Corporation 7

#### **MONUMENT PHOTO**

# **CONTEXT PHOTO (EAST)**





#### **ELEVATION DATA**

45.735 33.7810893 Latitude:

Level Date: 2012 Longitude: -118.0114885

Adjustment Date: 2012 Datum: NAD83 OCS 2007.00 EPOCH

#### MISC DATA AND NOTES

1973 Name: Notes:

1973 (NGVD29) Elv:

Destroyed:

Elevation:



DATUM: NAVD-88 (GG2012 ADJ)

**BENCHMARK:** OCS 1H-115-70

### MONUMENT DATA

Description: 3 3/4" OCS ALUMINUM

DISK

Stamping: 1H-115-70

Center Mark: NONE

Date: 12/29/2011

By: BH/KDM

#### Location:

#### **CONTEXT MAP**

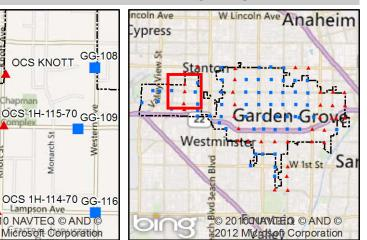
OCS KNOTT

Lampson Ave

© 2010 NAVTEQ © AND ©

2012 Microsoft Corporation

#### **LOCATOR MAP**



WESTERLY COR. OF A 5.5 FT. BY 14.5 FT. CURVED CONC. CATCH BASIN. MON. IS LOCATED IN THE NORTHEASTERLY COR. OF THE INT. OF CHAPMAN AVE. & KNOTT AVE., 52 FT. EASTERLY OF THE CL OF KNOTT & 55 FT. NORTHERLY OF THE CL OF CHAPMAN.

ST GARDEN GROVE

#### **MONUMENT PHOTO**

### **CONTEXT PHOTO (NORTH)**





#### **ELEVATION DATA**

33.7884251 Latitude:

Elevation: 45.810

Level Date: 2012 Longitude: -118.0109554

Adjustment Date: 2012 Datum: NAD83 OCS 2007.00 EPOCH

#### MISC DATA AND NOTES

1973 Name: Notes:

1973 (NGVD29) Elv:

Destroyed:



DATUM: NAVD-88 (GG2012 ADJ)

atella Ave

**BENCHMARK:** OCS 1H-143-90

#### MONUMENT DATA

Description: 3 3/4" OCS ALUMINUM

DISK

Stamping: 1H-143-90

Center Mark: NONE

Date: 1/26/2012

By: BH/KDM

#### Location:

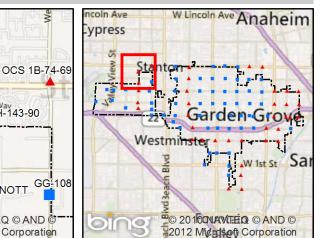
**CONTEXT MAP** 

OCS 1H-143-90

OCS KNOTT

© 2010 NAVTEQ © AND 2012 Microsoft Corporation

#### **LOCATOR MAP**



IN THE SOUTHWESTERLY COR. OF A 4.5 FT. BY 7.5 FT. CONC. CATCH BASIN. MON. IS LOCATED ALONG THE WESTERLY SIDE OF KNOTT AVE., 0.25 MILES SOUTHERLY OF KATELLA AVE., 46 FT. WESTERLY OF THE CL OF KNOTT & AT A "T" INT. ON KNOTT AVE. & THE "PUBLIC DUMP".

#### **MONUMENT PHOTO**



# **CONTEXT PHOTO (SOUTH)**



**LOCATION DATA** 

### **ELEVATION DATA**

52.078 33.7994184 Latitude:

Level Date: 2012 Longitude: -118.0111985

Adjustment Date: 2012 Datum: NAD83 OCS 2007.00 EPOCH

#### MISC DATA AND NOTES

1973 Name: Notes:

1973 (NGVD29) Elv:

Destroyed:

Elevation:



DATUM: NAVD-88 (GG2012 ADJ)

GG-154

Edinger Ave

Baker Memorial Golf

Course

OC'S FV-70-70

BENCHMARK: OCS FV-66-70

#### **MONUMENT DATA**

Description: 3 3/4" OCS ALUMINUM

DISK

Stamping: FV-66-70

Center Mark: NONE

Date: 1/26/2012

By: BH/KDM

#### Location:

**CONTEXT MAP** 

OCS SA-223-70

OCS FV-66-70

© 2010 NAVTEQ © AND © 2012 Microsoft Corporation

**LOCATOR MAP** 



IN THE SOUTHEAST COR. OF A 5.5 FT. BY 16 FT. CONC. CATCH BASIN. MON. IS LOCATED IN THE NORTHEAST COR. OF THE INT. OF EUCLID & EDINGER AVE., 42.5 FT. NORTHERLY OF THE CL OF EDINGER AVE. & 87.5 FT. EASTERLY OF THE LINE OF THE EAST CURB ALONG EUCLID.

#### **MONUMENT PHOTO**

### **CONTEXT PHOTO (WEST)**





#### **ELEVATION DATA**

**LOCATION DATA** 

Elevation: 53.353 Latitude: 33.7310302

Level Date: 2012 Longitude: -117.9368477

Adjustment Date: 2012 Datum: NAD83 OCS 2007.00 EPOCH

#### **MISC DATA AND NOTES**

1973 Name: Notes:

1973 (NGVD29) Elv:

Destroyed:



DATUM: NAVD-88 (GG2012 ADJ)

**BENCHMARK: OCS FV-70-70** 

#### MONUMENT DATA

Description: 3 3/4" OCS ALUMINUM

DISK

Stamping: FV-70-70

Center Mark: NONE

Date: 1/26/2012

By: BH/KDM

#### Location:

**CONTEXT MAP** 

GG-154

Edinger Ave David L

Baker Memorial

Golf

Course

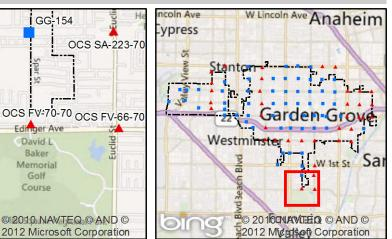
© 2010 NAVTEQ © AND ©

2012 Microsoft Corporation

Valley

Recreation

**LOCATOR MAP** 




IN THE NORTHWEST COR. OF AN 8 FT. BY 10 FT. CONC. CATCH BASIN. MON. IS LOCATED IN THE NORTHEAST COR. OF THE INT. OF EDINGER AVE. & WARD ST., 196 FT. NORTHERLY OF THE CL OF EDINGER AVE. & 26.5 FT. EASTERLY OF THE CL OF WARD ST.

#### **MONUMENT PHOTO**

# **CONTEXT PHOTO (SOUTH)**





### **ELEVATION DATA**

**LOCATION DATA** 

Elevation: 45.620 33.7312393 Latitude:

Level Date: 2012 Longitude: -117.9458628

Adjustment Date: 2012 Datum: NAD83 OCS 2007.00 EPOCH

#### MISC DATA AND NOTES

1973 Name: Notes:

1973 (NGVD29) Elv:

Destroyed:



DATUM: NAVD-88 (GG2012 ADJ)

BENCHMARK: OCS KNOTT

#### **MONUMENT DATA**

Description: 3 3/4" NGS BRONZE

BENCHMARK DISK

Stamping: KNOTT

Center Mark: NONE

Date: 1/26/2012

By: BH/KDM

#### Location:

**CONTEXT MAP** 

OCS 1H-143-90

OCS KNOTT GG-108

OCS 1H-115-70 GG-109

© 2010 NAVTEQ © AND © 2012 Microsoft Corporation

#### **LOCATOR MAP**



TOP OF A 12 IN. CONC. MON. MON. IS LOCATED ALONG THE EASTERLY SIDE OF KNOTT AVE., 0.3 MILES NORTHERLY OF THE CL OF CHAPMAN AVE., IN THE NORTHWEST COR. OF THE CHAPMAN EDUCATION CENTER SCHOOL GROUNDS, & 29 FT. SOUTHEASTERLY OF THE NORTHWEST FENCE COR. MON.

GG-110

### MONUMENT PHOTO

### **CONTEXT PHOTO (NORTHWEST)**





#### **ELEVATION DATA**

47.094

Latitude: 33.7928270

Level Date: 2012 Longitude: -118.0108480

Adjustment Date: 2012 Datum: NAD83 OCS 2007.00 EPOCH

#### **MISC DATA AND NOTES**

1973 Name: Notes:

1973 (NGVD29) Elv:

Destroyed:

Elevation:



OCS SA-186-70

TEQ @ AND @

DATUM: NAVD-88 (GG2012 ADJ)

OCS 1F-161-92

Med

**BENCHMARK:** OCS SA-185-70

#### **MONUMENT DATA**

Description: 3 3/4" OCS ALUMINUM

DISK

Stamping: SA-185-70

Center Mark: NONE

Date: 1/26/2012

By: BH/KDM

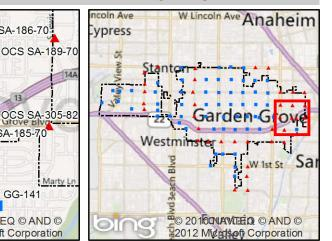
#### Location:

**CONTEXT MAP** 

OCS SA-280-75 OCS SA

OCS SA-304-82 OCS SA-185-7

#### **LOCATOR MAP**



IN THE NORTHERLY END OF A 0.6 FT. BY 10 FT. CONC. HEADWALL. MON. IS LOCATED IN THE SOUTHWESTERLY COR. OF THE INT. OF GARDEN GROVE BLVD. & THE WESTBOUND 22 FREEWAY ON-RAMP, AT THE NORTH END OF A WALL FOR A BOX CULVERT. LEVEL WITH THE WALL.

#### **MONUMENT PHOTO**

2012 Microsoft Corporation

### **CONTEXT PHOTO (NORTH)**





**LOCATION DATA** 

### **ELEVATION DATA**

33.7742222 Latitude:

Elevation: 109.942

Level Date: 2012 Longitude: -117.9063462

Adjustment Date: 2012 Datum: NAD83 OCS 2007.00 EPOCH

#### MISC DATA AND NOTES

1973 Name: Notes:

1973 (NGVD29) Elv:

Destroyed:



DATUM: NAVD-88 (GG2012 ADJ)

OCS-1F-168-04

Harbor Blvd

Grove lospital Med

Ctr

**BENCHMARK:** OCS SA-186-70

#### **MONUMENT DATA**

Description: 3 3/4" OCS ALUMINUM

DISK

Stamping: SA-186-70

Center Mark: NONE

Date: 1/26/2012

By: BH/KDM

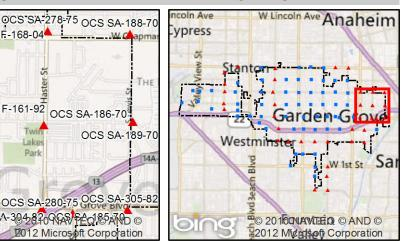
#### Location:

**CONTEXT MAP** 

OCS 1F-161-92 OCS SA-186-70

2012 Microsoft Corporation

#### **LOCATOR MAP**



IN THE NORTHEASTERLY COR. OF A 4 FT. BY 5 FT. CONC. CATCH BASIN. MON. IS LOCATED IN THE SOUTHWESTERLY COR. OF THE INT. OF LAMPSON AVE. & HASTER ST., 42 FT. WESTERLY OF THE CL OF HASTER & 77.5 FT. SOUTHERLY OF THE LINE OF THE SOUTH CURB ALONG LAMPSON.

#### **MONUMENT PHOTO**

### **CONTEXT PHOTO (NORTH)**





#### **ELEVATION DATA**

114.938

2012

33.7813943 Latitude:

Longitude:

-117.9062987

Adjustment Date: 2012

Datum: NAD83 OCS 2007.00 EPOCH

#### MISC DATA AND NOTES

1973 Name:

Notes:

1973 (NGVD29) Elv:

Destroyed:

Elevation:

Level Date:



DATUM: NAVD-88 (GG2012 ADJ)

BENCHMARK: OCS SA-188-70

#### **MONUMENT DATA**

Description: 3 3/4" OCS ALUMINUM

DISK

Stamping: SA-188-70

Center Mark: NONE

Date: 1/26/2012

By: BH/KDM

#### Location:

**CONTEXT MAP** 

OCS SA-278-75 OCS SA-188-70

apman Ave

THE BLOCK

© 2010 NAVTEQ © AND © 2012 Microsoft Corporation

OCS SA-189-70

JCI Media

Center

**LOCATOR MAP** 




IN THE NORTHEASTERLY COR. OF A 3 FT. BY 15.5 FT. CONC. CATCH BASIN. MON. IS LOCATED IN THE NORTHWEST COR. OF THE INT. OF LEWIS ST. & CHAPMAN AVE., 34 FT. WESTERLY OF THE CL OF LEWIS & 96.5 FT. NORTHERLY OF THE LINE OF THE NORTH CURB ALONG CHAPMAN.

#### **MONUMENT PHOTO**

### **CONTEXT PHOTO (SOUTH)**





**LOCATION DATA** 

### **ELEVATION DATA**

131.838

Latitude: 33.7893001

Level Date: 2012 Longitude: -117.8976236

Adjustment Date: 2012 Datum: NAD83 OCS 2007.00 EPOCH

#### **MISC DATA AND NOTES**

1973 Name: Notes:

1973 (NGVD29) Elv:

Destroyed:

Elevation:



ICI Media

Center

DATUM: NAVD-88 (GG2012 ADJ)

BENCHMARK: **OCS SA-189-70** 

#### **MONUMENT DATA**

Description: 3 3/4" OCS ALUMINUM

DISK

Stamping: SA-189-70

Center Mark: NONE

Date: 1/26/2012

By: BH/KDM

#### Location:

#### **CONTEXT MAP**

SA-278-75 OCS SA-188-70

apman Ave

THE BLOCK

OCS SA-189-7

OCS SA-305-82

2012 Microsoft Corporation

#### **LOCATOR MAP**



IN THE SOUTHEASTERLY COR. OF A 5 FT. BY 8 FT. CONC. CATCH BASIN. MON. IS LOCATED IN THE NORTHEASTERLY COR. OF THE INT. OF LEWIS ST. & LAMPSON AVE., 37.5 FT. WESTERLY OF THE CL OF LAMPSON & 64 FT. EASTERLY OF THE PROLONGATION OF THE EAST CURB ALONG LEWIS.

OCS SA-186-70

#### **MONUMENT PHOTO**

### **CONTEXT PHOTO (WEST)**





### **ELEVATION DATA**

123.448 Latitude: 33.7817888

Level Date: 2012 Longitude: -117.8971613

Adjustment Date: 2012 Datum: NAD83 OCS 2007.00 EPOCH

#### **MISC DATA AND NOTES**

1973 Name: Notes:

1973 (NGVD29) Elv:

Destroyed:

Elevation:



DATUM: NAVD-88 (GG2012 ADJ)

GG-159 Ctr

len Grove Blvd

OCS 1F-160-92

OCS 1F-167-99

**BENCHMARK:** OCS SA-222-70

#### **MONUMENT DATA**

Description: 3 3/4" OCS ALUMINUM

DISK

Stamping: SA-222-70

Center Mark: NONE

Date: 1/5/2012

By: BH/KDM

#### Location:

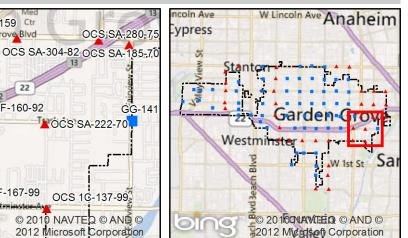
#### **CONTEXT MAP**

▲OCS SA-222-70

OCS 1C-137-99

2012 Microsoft Corporation

#### **LOCATOR MAP**



TOP OF A 4 IN. BY 4 IN. CONC. POST. MON. IS LOCATED IN THE SOUTHWEST COR. OF THE INT. OF TRASK AVE. & CLINTON ST., 58 FT. SOUTHERLY OF THE CL OF TRASK AVE. & 25 FT. WESTERLY OF THE CL OF CLINTON ST. MON. IS 0.3 FT. LOWER THAN THE WALK.

#### **MONUMENT PHOTO**

### **CONTEXT PHOTO (NORTH)**





**LOCATION DATA** 

### **ELEVATION DATA**

100.478

33.7669605 Latitude:

Elevation:

Level Date: 2012 Longitude: -117.9117246

Adjustment Date: 2012 Datum: NAD83 OCS 2007.00 EPOCH

#### MISC DATA AND NOTES

1973 Name: Notes:

1973 (NGVD29) Elv:

### Destroyed:



OCS SA-313-83

OCS SA-223-70

OCS FV-66-70

© 2010 NAVTEQ© AND © 2012 Microsoft Corporation

DATUM: NAVD-88 (GG2012 ADJ)

GG-153

BENCHMARK: OCS SA-223-70

#### MONUMENT DATA

Description: 3 3/4" OCS ALUMINUM

DISK

Stamping: SA-223-70

Center Mark: NONE

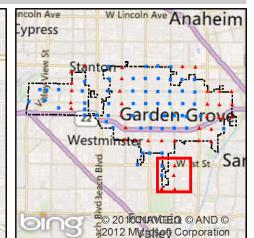
Date: 1/26/2012

By: BH/KDM

#### Location:

CONTEXT MAP

**LOCATOR MAP** 



IN THE SOUTHEAST COR. OF A 3.5 FT. BY 12 FT. CONC. CATCH BASIN. MON. IS LOCATED IN THE NORTHWEST COR. OF THE INT. OF MCFADDEN AVE. & EUCLID, 390 FT. NORTHERLY OF THE PROLONGATION OF THE NORTH CURB ALONG MCFADDEN & 44 FT. WESTERLY OF THE CL OF EUCLID.

#### **MONUMENT PHOTO**

### **CONTEXT PHOTO (NORTH)**





### **ELEVATION DATA**

**LOCATION DATA** 

Elevation: 56.212 Latitude: 33.7393060

Level Date: 2012 Longitude: -117.9375389

Adjustment Date: 2012 Datum: NAD83 OCS 2007.00 EPOCH

#### **MISC DATA AND NOTES**

1973 Name: Notes:

1973 (NGVD29) Elv:

Destroyed:



DATUM: NAVD-88 (GG2012 ADJ)

**BENCHMARK:** OCS SA-278-75

#### **MONUMENT DATA**

Description: 3 3/4" OCS ALUMINUM

DISK

Stamping: SA-278-75

Center Mark: NONE

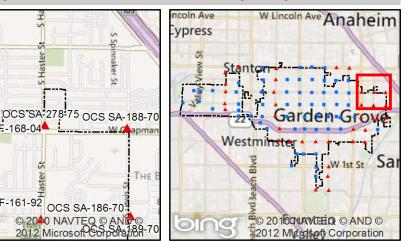
Date: 1/26/2012

By: BH/KDM

#### Location:

**CONTEXT MAP** 

**LOCATOR MAP** 



TOP OF A 6 IN. BY 6 IN. CONC. POST. MON. IS LOCATED IN THE NORTHEASTERLY COR. OF THE INT. OF HASTER ST. & CHAPMAN AVE., 207 FT. NORTHERLY OF THE CL OF CHAPMAN, 43 FT. EASTERLY OF THE CL OF HASTER & 1 FT. EASTERLY OF THE CURB FACE.


2012 Microsoft Corpo

OCS 1F-168-04

# **MONUMENT PHOTO**



# **CONTEXT PHOTO (SOUTH)**



**LOCATION DATA** 

33.7894447

### **ELEVATION DATA**

130.541 Latitude:

Level Date: 2012 Longitude: -117.9060714

Adjustment Date: 2012 Datum: NAD83 OCS 2007.00 EPOCH

#### MISC DATA AND NOTES

1973 Name: Notes:

1973 (NGVD29) Elv:

Destroyed:

Elevation:



Block

Orano

DATUM: NAVD-88 (GG2012 ADJ)

OCS 1F-161-92 OCS SA-186-70

OCS SA-304-82 OCS SA-1,85-7,0

Grove ospital Med

Blvd-

**BENCHMARK:** OCS SA-280-75

#### **MONUMENT DATA**

Description: 3 3/4" OCS ALUMINUM

DISK

Stamping: SA-280-75

Center Mark: NONE

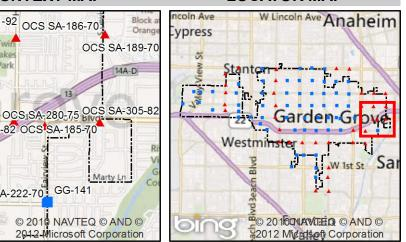
Date: 1/26/2012

By: BH/KDM

#### Location:

**CONTEXT MAP** 

**LOCATOR MAP** 



TOP OF A 6 IN. BY 6 IN. CONC. POST. MON. IS LOCATED IN THE SOUTHWEST COR. OF THE INT. OF GARDEN GROVE BLVD. & FAIRVIEW ROAD, 224 FT. SOUTHERLY OF THE CL OF GARDEN GROVE BLVD. & 49.5 FT. WESTERLY OF THE CL OF FAIRVIEW ROAD.

© 2010 NAVTEQ © AND © 2012 Microsoft Corporation

#### **MONUMENT PHOTO**

### **CONTEXT PHOTO (SOUTH)**





**LOCATION DATA** 

### **ELEVATION DATA**

33.7738326 Latitude:

Elevation: 109.688

Level Date: 2012 Longitude: -117.9031935

Adjustment Date: 2012 Datum: NAD83 OCS 2007.00 EPOCH

#### MISC DATA AND NOTES

1973 Name: Notes:

1973 (NGVD29) Elv:

Destroyed:



OCS 1F-161-92

DATUM: NAVD-88 (GG2012 ADJ)

Park GG-126

**BENCHMARK:** OCS SA-304-82

#### **MONUMENT DATA**

Description: 3 3/4" OCS ALUMINUM

DISK

Stamping: SA-304-82

Center Mark: NONE

Date: 1/26/2012

By: BH/KDM

#### Location:

**CONTEXT MAP** 

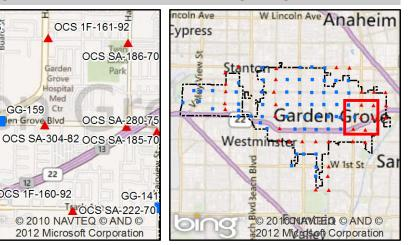
Grove

GG-159 Ctr

len Grove Blvd

OCS 1F-160-92

**LOCATOR MAP** 



TOP OF A 6 IN. BY 6 IN. CONC. POST. MON. IS LOCATED IN THE SOUTHEAST COR. OF THE INT. OF PALM ST. & GARDEN GROVE BLVD., 52.5 FT. SOUTHERLY OF THE CL OF GARDEN GROVE BLVD. & 28.6 FT. EASTERLY OF THE CL OF PALM ST.

© 2010 NAVTEQ © AND © 2012 Microsoft Corporation

#### **MONUMENT PHOTO**

# **CONTEXT PHOTO (EAST)**





### **ELEVATION DATA**

**LOCATION DATA** 

Elevation: 106.290 33.7742455 Latitude:

Level Date: 2012 Longitude: -117.9147186

Adjustment Date: 2012 Datum: NAD83 OCS 2007.00 EPOCH

#### MISC DATA AND NOTES

1973 Name: Notes:

1973 (NGVD29) Elv:

Destroyed:



OCS SA-189-70

River View Golf

© 2010 NAVTEQ © AND © 2012 Microsoft Corporation

DATUM: NAVD-88 (GG2012 ADJ)

OCS SA-186-70

OCS SA-185-70

BENCHMARK: OCS SA-305-82

#### **MONUMENT DATA**

Description: 3 3/4" OCS ALUMINUM

DISK

Stamping: SA-305-82

Center Mark: NONE

Date: 1/26/2012

By: BH/KDM

#### Location:

#### **CONTEXT MAP**

OCS SA-280-75 OCS SA-305-82

#### **LOCATOR MAP**



TOP OF A 6 IN. BY 6 IN. CONC. POST. MON. IS LOCATED IN THE SOUTHWEST COR. OF THE INT. OF GARDEN GROVE BLVD. & LEWIS ST., 84.3 FT. SOUTHERLY OF THE CL OF GARDEN GROVE BLVD. & 46 FT. WESTERLY OF THE CL LINE OF LEWIS TO THE SOUTH.

#### **MONUMENT PHOTO**

### **CONTEXT PHOTO (SOUTH)**





#### **ELEVATION DATA**

200/1110112/

Elevation: 112.336 Latitude: 33.7742376

Level Date: 2012 Longitude: -117.8975932

Adjustment Date: 2012 Datum: NAD83 OCS 2007.00 EPOCH

#### **MISC DATA AND NOTES**

1973 Name: Notes:

1973 (NGVD29) Elv:

Destroyed:



DATUM: NAVD-88 (GG2012 ADJ)

BENCHMARK: OCS SA-313-83

#### MONUMENT DATA

Description: 3 3/4" OCS ALUMINUM

DISK

Stamping: SA-313-83

Center Mark: NONE

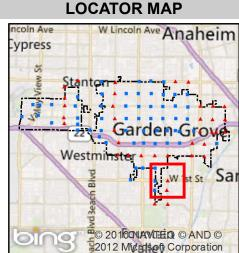
Date: 1/26/2012

By: BH/KDM

#### Location:

CONTEXT MAP





IN THE NORTHEAST COR. OF A 6 FT. BY 5 FT. CONC. CATCH BASIN. MON. IS LOCATED IN THE SOUTHEAST COR. OF THE INT. OF FIRST ST. & EUCLID ST., 50 FT. SOUTHERLY OF THE CL OF FIRST ST. & 63 FT. EASTERLY OF THE CL OF EUCLID ST.

### **MONUMENT PHOTO**



# **CONTEXT PHOTO (WEST)**



#### **ELEVATION DATA**

65.336

Latitude:

33.7449053

**LOCATION DATA** 

Level Date: 2012

Longitude:

-117.9372642

Adjustment Date: 2012

Datum:

NAD83 OCS 2007.00 EPOCH

#### **MISC DATA AND NOTES**

1973 Name:

Elevation:

Notes:

1973 (NGVD29) Elv:

Destroyed: